

Wind Farm Regulations 2021 Public Hearing Presentation

4/29/2021



Welcome & Thank you

Please follow all guidance from the Boone County Public Health Order and Southern Boone R-1 School District regarding the COVID-19 pandemic.

We ask that all persons wear a face mask and maintain 6-feet of physical distance from other parties when possible.

Chairman Opening Statement



<u>Purpose</u>

The intent of the regulations being discussed tonight is to provide a fair process for the County to evaluate and decide, whether a proposed windfarm should be allowed in Boone County and the manner in which the windfarm would be developed and operated. The process includes two separate decision-making processes.

The **first step** will be to decide whether to create a Wind Energy Conversion Overlay District (WECOD). The process to establish a WECOD in Boone County is **extensive** and requires the applicant to obtain the consent of a super-majority of property owners within the proposed WECOD **and** demonstrate to the Planning and Zoning Commission and the County Commission that the proposal meets or exceeds local standards. The Planning and Zoning Commission and the County Commission will each conduct at least one public hearing.

The **second step** occurs only after a WECOD is established. In this step, the proponent will have to obtain a Conditional Use Permit (CUP) from the County Commission for each wind turbine. Public hearings are required at this step too. Only after the CUP is issued, can the County issue a building permit for a wind turbine.



Process overview

Express interest in establishing WECS-C (Commercial Wind Farm)

Step 1: Apply for Wind Energy Conversion Overlay District (WECOD)

Step 2: Apply for Conditional Use Permits for towers and accessory structures within WECOD

Applicant must meet all criteria for approval, pay fees, and meet established timeline



Clarification

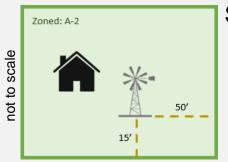
Existing Regulations

Proposed Regulations

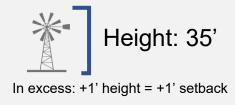
WECS-S Small Residential Turbines

On-site personal use

Location: Agriculture or Residential Zoned



Setback: 6'- 50'

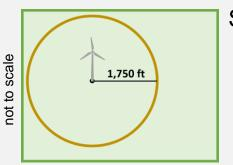


Neighbor support not necessary

CUP required <u>IF</u> height 100' – 175'
Mailed notice to all property
owners within 1000'

WECS-C Commercial Wind Turbines

Off-site **commercial** use Location: Agriculture or Industrial Zoned



Setback: 1750'



Height: 355'

Neighbors would need to support

WECOD required CUP required



WECOD is composed of two parts:

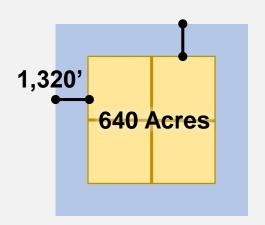
- Primary District
- Buffer Area

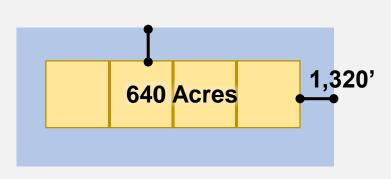
Primary District:

This is the area wind turbines may be located in. It's based on location of property proposing to establish a Wind Farm. The minimum size is 640 Acres (4 contiguous Quarter-Sections)

Buffer Area:

NO wind turbines may be constructed here. The buffer extends outward from the perimeter of the Primary District to **1,320 feet** (1/4 mile)







Example: Farmer **STAR**

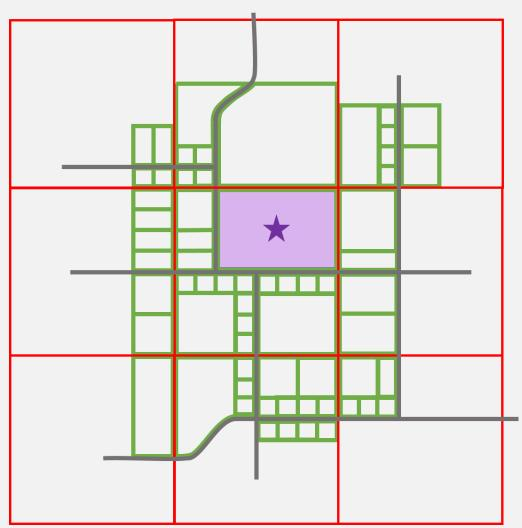
KEY

= Property Line

= Section

= Farmer STAR Property

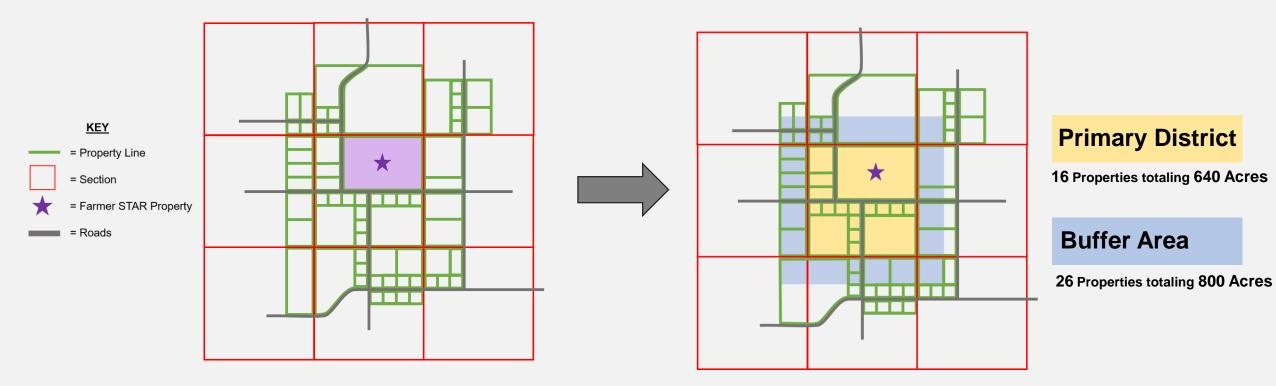
= Roads





Example:

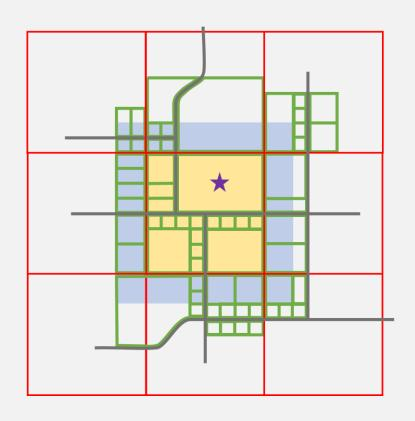
If Farmer **STAR** wanted to establish a Commercial Wind Farm on his 240-acre piece of land he would need to apply for a WECOD that contains 4 contiguous quarter sections.





Example:

Farmer **STAR** would need to **submit a petition** to the Director of Resource Management which includes the notarized signatures of:

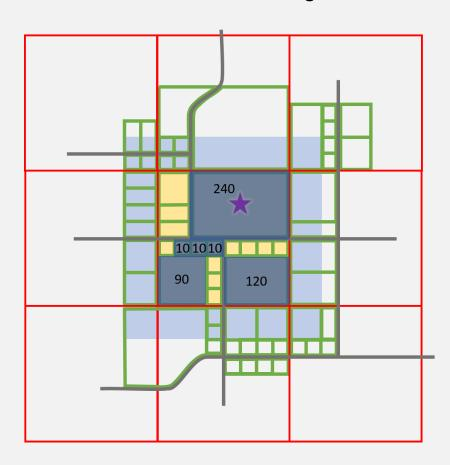


- **A.)** The owners of at least 75% of the **total** acreage within the primary district
- **B.)** at least 67% of the *property-owners* within the primary district
- **C.)** at least 67% of the *property-owners* within the buffer area



Example:

Farmer STAR would need to submit a petition to the Director of Resource Management which includes the notarized signatures of:



- A.) The owners of at least 75% of the total acreage within the primary district
- B.) at least 67% of the property-owners within the primary district
- **C.**) at least 67% of the property-owners within the buffer area

Equation:

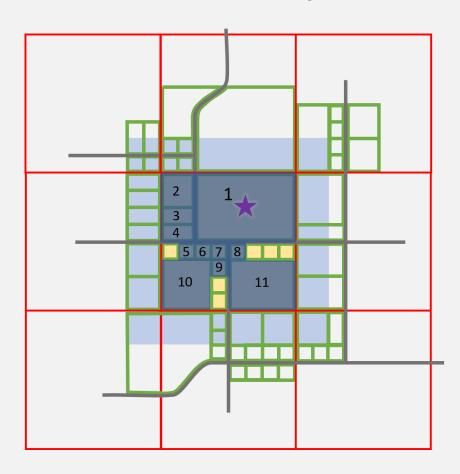
Primary District includes: 640 Acres

640 x 75% = **480** Acres ~ Petition signers must own at least 480 Acres



Example:

Farmer STAR would need to submit a petition to the Director of Resource Management which includes the notarized signatures of:



- A.) The owners of at least 75% of the total acreage within the primary district
- B.) at least 67% of the property-owners within the primary district
- **C.**) at least 67% of the property-owners within the buffer area

Equation:

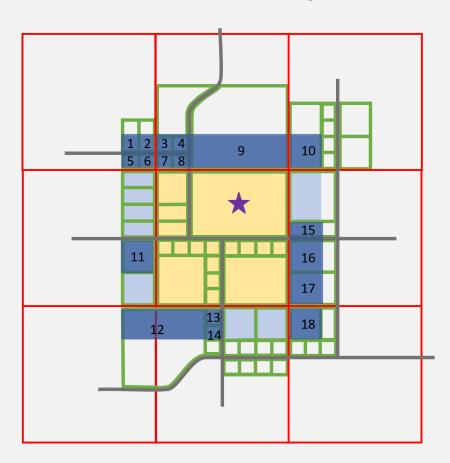
Primary District includes: 17 owners (including Farmer STAR)

 $17 \times 67\% = 11.39 \sim \text{rounds to } 11 \text{ property-owners } \text{must sign petition}$



Example:

Farmer STAR would need to submit a petition to the Director of Resource Management which includes the notarized signatures of:



- A.) The owners of at least 75% of the total acreage within the primary district
- B.) at least 67% of the property-owners within the primary district
- **C.**) at least 67% of the property-owners within the buffer area

Equation:

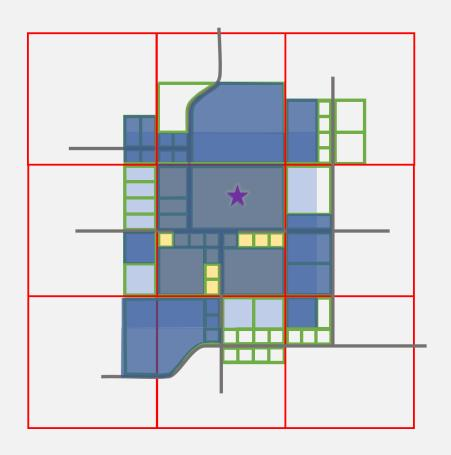
Buffer Area includes: 26 owners

26 x 67% = 17.72 owners ~ rounds up to **18** owners <u>must</u> sign petition



Example:

Farmer STAR must meet ALL of the signature requirements in order to be considered for a WECOD

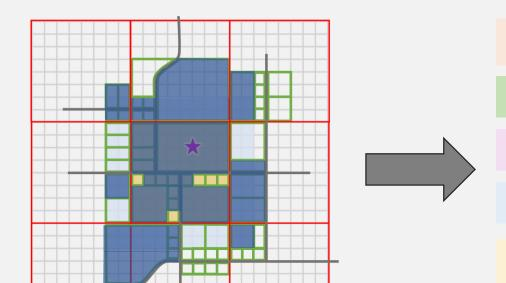


- **A.)** The owners of at least 75% of the *total* acreage within the primary district
- **B.)** at least 67% of the *property-owners* within the primary district
- **C.)** at least 67% of the *property-owners* within the buffer area



Example:

IF Farmer STAR can get the required signatures on the petition, THEN he would need to meet series of criteria



- Submit Complete Application
- Pay Fees
- Notify Neighbors
- Meet Approval Standards
- Meet Siting and Performance Standards



Example: Farmer STAR would need to submit a completed application including an:

Overlay District Plan




- Legal Description of land
- Aerial Photography of region
- Location and dimensions of existing structures
- Location and dimensions of proposed structures
- All environmentally sensitive areas within WECOD



Example: Farmer STAR would need to submit a completed application including a:

Computer Generated Visual Simulation

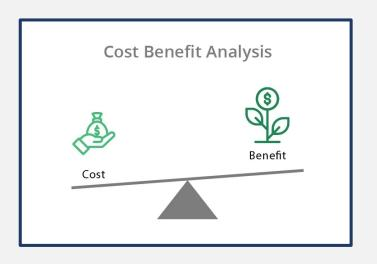


- Impacts from turbine blades on surrounding area
- Viewpoints from houses who did **not** sign the Petition for Application
- Viewpoints from houses 1000' outside of WECOD boundary
- Up to 12 additional viewpoints



Example: Farmer STAR would need to submit a completed application including an:

Economic Cost Benefit Analysis



- Impact of the project on local and state economy
- Amount of property taxes to be generated
- Amount of sales taxes to be generated
- Number of permanent jobs gained and estimated payroll
- Impact on property values



Example: Farmer **STAR** would need to submit a **completed application** including an:

Environmental Assessment

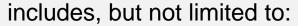


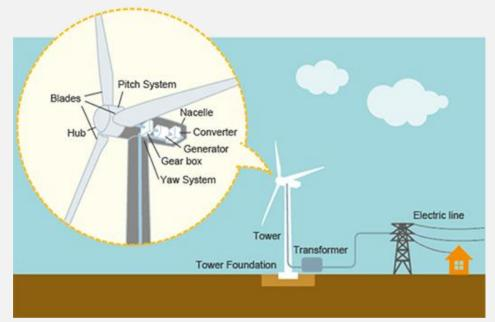
- Must follow United States Fish and Wildlife Service Land Based Wind Energy Guidelines
- Impact on wildlife and wildlife habitat
- Impact on soil erosion, and water quality
- Noise levels, shadow flicker and blade glint



Example: Farmer **STAR** would need to submit a **completed application** including a:

Description of Turbine(s)



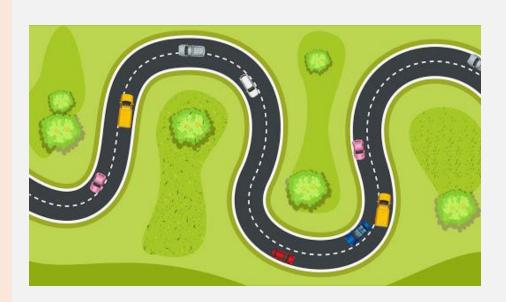


- Type of Turbine, Model number
- Size of tower, blades, foundation, etc.
- Construction Materials
- Color Scheme
- Performance, safety, and noise characteristics



Example: Farmer **STAR** would need to submit a **completed application** including a:

Traffic Plan

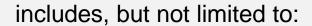


- Anticipated volume of traffic during/ after construction
- Routes for oversized and heavy equipment
- Method of assurance regarding road repair to public entities
- All impacts to the transportation network should be mitigated to the maximum extent practicable



Example: Farmer **STAR** would need to pay **all associated costs** including:

Pay Fees





- Public Notice Fees
- Costs of completing application documentation
- Review fee determined by County Commission



Example: County will **notify** the following when public hearings occur on Farmer **STAR**'s behalf:

Notice Procedures



- All property owners within the proposed WECOD
- All property owners within 1000' of the boundary of WECOD
- Newspaper with circulation in their area including a locality map
 - Columbia Daily Tribune
 - Centralia Fireside Guard
 - Boone County Journal Wind Farm Regulations 2021
 Public Hearing Presentation



Example:

Farmer STAR would need to pass Commission Approval Standards including

demonstrating:

Natural and Biological Resources




- Turbines should not be located in areas that have a large potential for biological conflicts
- Avoid large intact areas of native vegetation that haven't been disturbed by man made developments
- Avoid areas that would interfere with important wildlife migratory corridors and staging areas.



Example: Farmer STAR would need to pass Commission Approval Standards including

demonstrating:

Visual Impacts



- Avoid sites that are visible from scenic byways, scenic overlooks, public parks, Conservation Areas, and Wildlife Refuges
- Supporting structures, roads, and fences on the site should be minimized
- Turbines should appear similar and shall be a shade of white




Example:

Farmer STAR would need to pass Commission Approval Standards including

demonstrating:

Visual Impacts



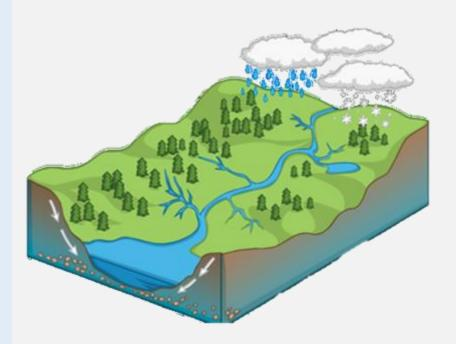
- Each turbine shall maintain a minimum spacing of six (6) times the diameter of its rotor from any other turbine
- Intra-project power lines having a voltage of 34,500 volts or less shall be buried
- Transformers and other electric equipment should be hidden from view



Example: Farmer STAR would need to pass Commission Approval Standards including

demonstrating:

Soil Erosion and Water Quality



- Avoid construction activities on slopes that are steep or susceptible to erosion
- Improved private access roads and construction staging areas should be kept to a minimum
- One-lane private access roads are recommended
- The number and size of staging areas should be minimized



Example: Farmer STAR would need to meet siting and performance standards including:

Noise Management



- Must meet established standards for noise
- Standards regarding noise level are upheld and have maximum limitation
- Project owner shall provide an acoustical study that shall demonstrate compliance with the regulatory noise standard



Example: Farmer STAR would need to meet siting and performance standards including:

Visual Impacts



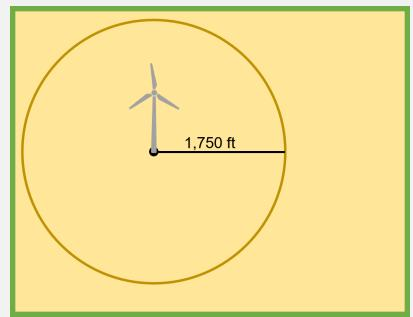
- Turbines shall have the same number of rotor blades, spinning in the same direction
- Turbines should have the same height from blade tip to the ground
- Clusters of machines shall be limited to no more than 12 machines per cluster.
- The maximum height of the turbines should be 355 feet.
- Outdoor storage is generally not permitted, except during construction
 Wind Farm Regulations 2021



Example: Farmer **STAR** would need to **meet siting and performance standards** including:

Safety





- Turbine shall maintain a minimum clearance of 15-feet from the ground
- Individual wind turbines shall be set back 1,750-feet from all public road rights of way
- Individual wind turbines shall be set back 1,750-feet from all property lines
 - Planning and Zoning commission considered several setback requirements as a balance between safety, equity, and other community concerns



Example: Farmer **STAR** would need to **meet siting and performance standards** providing:

Financial Security



Ensures that the project owner provides adequate funding to pay the costs associated with:

- Decommissioning and Site Reclamation
- Removal of individual turbines and accessory structures in the event of abandonment.

Tax dollars are not to be spent on reclaiming WECOD areas

Security = Estimated Decommissioning and Site Reclamation Cost x (1.5)



Example: Farmer **STAR** would need to **meet siting and performance standards** providing:

Reclamation

Owner Initiated:

When the project has completed its life span, the owner shall abide by County standards to reclaim land. Financial Security will be released.




County Initiated:

If owner has abandoned project, the County may use provided Financial Security to complete the reclamation of land.


Tax dollars are not to be spent on County Initiated Reclamation



WECOD




(Wind Energy Conversion Overlay District)



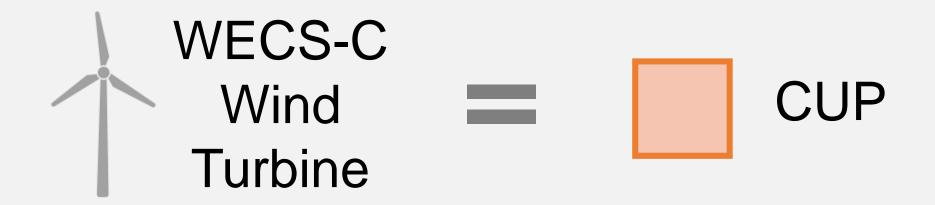
CUP

(Conditional Use Permit)





CUP (Conditional Use Permit)



Every turbine and accessory structure must be covered by a Conditional Use Permit –

- Applicant must apply for a CUP
- The CUP application must provide details specific to the structure's location and conditions



CUP (Conditional Use Permit)

The applicant would need to provide a wide variety of documentation in addition to the application from the *corresponding* WECOD for each CUP



- Project Owner Information
- A detailed Site Plan
- Environmental Assessment
- Detail Description of Turbine(s) including size, height, rotor material, etc.
- A plan for the physical security of the site



CUP (Conditional Use Permit)

The WECS-C CUP must comply with Section 15 within the Zoning Regulations in addition to the criteria laid out within these regulations.


Conditions



- Limitation on future subdividing of land
- Must enter a transportation mitigation agreement with County Commission
- Continually comply with U.S. Fish and Wildlife Service Land Based Wind Energy Guidelines



Failure to Perform



WECOD

The County Commission shall have the authority, after a public hearing, to remove the WECOD if it determines that no WECS-C have been constructed in the District within a period of **ten (10) years** from the date of the County Commission Order that established the WECOD.



CUP

Any approved conditional use permit should be utilized within **one (1) year** of approval by the County Commission.

An invalidated permit can only be renewed by reapplication and approval as outlined within Section 15 of the Zoning Regulations.

If an applicant fails to meet **any** of the criteria outlined within the regulations, then the application shall fail. Whether or not an application meets all requirements is ultimately the decision of the County Commission.



This information can be found on our website

www.showmeboone.com/resource-management/WECOD

This slideshow will be made available online as well as:

Links to the draft Regulations

Wind Farm Frequently Asked Questions

The email address WECOD@BooneCountyMO.org

Written comments may be submitted to Resource Management through April 30, 2021