22/-2023

STATE OF MISSOURI

May Session of the April Adjourned

Term. 20 23

County of Boone

ea.

16th

day of

May

20 23

the following, among other proceedings, were had, viz:

In the County Commission of said county, on the

Now on this day, the County Commission of the County of Boone does hereby adopt the Findings of Fact and Conclusions of Law and issue Conditional Use Permits for On Point Construction, Inc. to allow construction of a duplex in the Single Family Residential (R-S) District on Lot 35 of Scottsdale Subdivision located at 2591 S. Casa Circle and allow construction of a duplex on Lot 36 of Scottsdale Subdivision located at 4312 W. Mesa Drive.

Done this 16th day of May 2023.

ATTEST:

Brianna L. Lennon

Clerk of the County Commission

Kip Kendrick

Presiding Commissioner

Justin Aldred

District I Commissioner

Janet M. Thompson

CONDITIONAL USE PERMIT BOONE COUNTY, MISSOURI

PROPERTY OWNER: On Point Construction

ADDRESS: 4312 W. Mesa Drive

LEGAL DESCRIPTION: Lot 36, Scottsdale Subdivision Block II, Recorded in Plat Book 10 Page

200.

TAX PARCEL: 16-420-20-01-014.00

ZONING: R-S, Single-Family Residential

DATE APPROVED: April 6, 2023

CONDITIONAL USE: Construction of a duplex.

CONDITIONS OF APPROVAL:

None.

VOID DATE: Void if not used for 12-month period.

EXPIRATION DATE: N/A

ORDER OF APPROVAL

The Boone County Commission through its presiding officer hereby approves issuance of the above conditional use permit as prescribed above, subject to the conditions of approval specified above. Subject to the conditions for issuance and use of this permit, the Commission finds in issuance of this permit that all requirements for issuance are satisfied and that the Commission further makes its findings of fact and conclusions of law in accordance with the provisions, shown below, validating issuance of this permit. This permit shall not be valid unless countersigned by the Director of the Boone County Department of Resource Management and shall expire unless the use authorized hereunder is exercised within one year after the approval date shown above or is discontinued for a continuous period of 12-months. This permit shall also be revocable for violation of any term or condition contained in this permit upon the complaint of the Director and a showing of good cause upon order of the Boone County Commission in accordance with the regulations applicable hereto.

ATTEST:

BOONE COUNTY, MISSOURI BOONE COUNTY COMMISSION

APPROVED:

Director, Boone County Resource Management Department

Dated: 5.16. 2023

FINDINGS OF FACT AND CONCLUSIONS OF LAW

Subject to the conditions of approval, the Boone County Commission finds and concludes in issuance of this permit that:

- 1. The establishment, maintenance, operation and use of the conditional use permit issued hereunder will not be detrimental to or endanger the public health, safety, comfort or general welfare, and
- 2. The conditional use permit issued hereunder will not be injurious to the use and enjoyment of other property in the immediate vicinity of the property which is the subject matter of this permit with respect to the purposes already permitted by these regulations, and
- 3. The conditional use permit and authorized uses thereunder will not substantially diminish or impair property values of existing properties in the neighborhood surrounding the property, which is the subject matter of this permit, and
- 4. All necessary public facilities for use of the land subject to this permit are or will be available if the conditions for issuance are satisfied, and
- 5. The conditional use permit issued hereunder and the authorized uses under such permit will not impede the normal or orderly development or improvement of surrounding property for the uses permitted within the zoning district, and
- 6. The grant of this conditional use permit will not hinder the flow of traffic or result in traffic congestion on the public roads and that adequate access points to the subject property from public streets are available, and
- 7. The uses authorized by this conditional use permit are otherwise in conformity with the regulations pertaining to the zoning districts in which the uses are located and that there is a public necessity for the issuance of the conditional use permit hereunder.

The Commission, by authorizing issuance of the conditional use permit hereunder, further concludes as a matter of law that issuance of the permit is proper under the zoning regulations of Boone County in effect at the time of issuance and the general statutes and laws of this state.

Additional Findings:

The County Commission further finds as fact in support of issuance of this conditional use permit the following to be true:

This facility can be operated such that it will have no impact on the neighborhood, existing utilities, property values or road access.

CONDITIONAL USE PERMIT BOONE COUNTY, MISSOURI

PROPERTY OWNER: On Point Construction

ADDRESS: 2585 S Casa Circle

LEGAL DESCRIPTION: Lot 35, Scottsdale Subdivision Block II, Recorded in Plat Book 10 Page

200.

TAX PARCEL: 16-420-20-01-013.00

ZONING: R-S, Single-Family Residential

DATE APPROVED: April 6, 2023

CONDITIONAL USE: Construction of a duplex.

CONDITIONS OF APPROVAL:

None.

VOID DATE: Void if not used for 12-month period.

EXPIRATION DATE: N/A

ORDER OF APPROVAL

The Boone County Commission through its presiding officer hereby approves issuance of the above conditional use permit as prescribed above, subject to the conditions of approval specified above. Subject to the conditions for issuance and use of this permit, the Commission finds in issuance of this permit that all requirements for issuance are satisfied and that the Commission further makes its findings of fact and conclusions of law in accordance with the provisions, shown below, validating issuance of this permit. This permit shall not be valid unless countersigned by the Director of the Boone County Department of Resource Management and shall expire unless the use authorized hereunder is exercised within one year after the approval date shown above or is discontinued for a continuous period of 12-months. This permit shall also be revocable for violation of any term or condition contained in this permit upon the complaint of the Director and a showing of good cause upon order of the Boone County Commission in accordance with the regulations applicable hereto.

ATTEST:

BOONE COUNTY, MISSOURI BOONE COUNTY COMMISSION

APPROVED

Director, Boone County Resource Management Department

Dated: 5.16.2023

FINDINGS OF FACT AND CONCLUSIONS OF LAW

Subject to the conditions of approval, the Boone County Commission finds and concludes in issuance of this permit that:

- 1. The establishment, maintenance, operation and use of the conditional use permit issued hereunder will not be detrimental to or endanger the public health, safety, comfort or general welfare, and
- 2. The conditional use permit issued hereunder will not be injurious to the use and enjoyment of other property in the immediate vicinity of the property which is the subject matter of this permit with respect to the purposes already permitted by these regulations, and
- 3. The conditional use permit and authorized uses thereunder will not substantially diminish or impair property values of existing properties in the neighborhood surrounding the property, which is the subject matter of this permit, and
- 4. All necessary public facilities for use of the land subject to this permit are or will be available if the conditions for issuance are satisfied, and
- 5. The conditional use permit issued hereunder and the authorized uses under such permit will not impede the normal or orderly development or improvement of surrounding property for the uses permitted within the zoning district, and
- 6. The grant of this conditional use permit will not hinder the flow of traffic or result in traffic congestion on the public roads and that adequate access points to the subject property from public streets are available, and
- 7. The uses authorized by this conditional use permit are otherwise in conformity with the regulations pertaining to the zoning districts in which the uses are located and that there is a public necessity for the issuance of the conditional use permit hereunder.

The Commission, by authorizing issuance of the conditional use permit hereunder, further concludes as a matter of law that issuance of the permit is proper under the zoning regulations of Boone County in effect at the time of issuance and the general statutes and laws of this state.

Additional Findings:

The County Commission further finds as fact in support of issuance of this conditional use permit the following to be true:

This facility can be operated such that it will have no impact on the neighborhood, existing utilities, property values or road access.

222-2023

STATE OF MISSOURI

ea.

May Session of the April Adjourned

Term. 20 23

County of Boone

J . . . :

16th

day of

May

20 23

the following, among other proceedings, were had, viz:

In the County Commission of said county, on the

Now on this day, the County Commission of the County of Boone does hereby acknowledge the attached report documenting the Contracts approved by the Purchasing Director during the month of April 2023 as the County's Purchasing Agent (as designated in Commission Order 114-2022).

Done this 16th day of May 2023.

ATTEST:

Brianna L. Lennon

Clerk of the County Commission

Kip Kendrick

Presiding Commissioner

Justin Aldred

District I Commissioner

Janet M. Thompson

Boone County Purchasing

Melinda Bobbitt, CPPO Director of Purchasing



613 E. Ash, Room 110 Columbia, MO 65201 Phone: (573) 886-4391 Fax: (573) 886-4390

MEMORANDUM

TO:

Boone County Commission

FROM:

Melinda Bobbitt, CPPO, CPPB

DATE:

May 15, 2023

RE:

Contracts and Amendments Signed by Purchasing Director in April 2023

Attached is the list of contracts and amendments that were awarded in April 2023 and signed by the Purchasing Director.

The *Notice of Awards* that explains the justification for award is posted on our web page at www.showmeboone.com / Purchasing / Notice of Awards. The *Bid Tabulation* listing the Bidders/Offerors with pricing is also posted there. These contract documents have been added to the Boone County Clerk bid file.

att: List of Contracts/Amendments

Contracts and Amendments Signed by Purchasing Director - April 2023

Description	Vendor	Award	
	Christensen Construction	Term &	
Mill & Overlay	Co.	Supply	
		Amendment	
Description	Vendor	Amount	Description
CAST - Chid and Adolescent Sexual Treatment	The Curators of the University of MO	\$0.00	Changing "Group Therapy - Child" and "Group Therapy - Adult" to a single fund titled "Best Practices Training"
	Mill & Overlay Description CAST - Chld and	Christensen Construction Co. Description Vendor CAST - Chld and Adolescent Sexual The Curators of the	Christensen Construction Co. Mill & Overlay Co. Amendment Amount CAST - Chld and Adolescent Sexual Christensen Construction Term & Supply Amendment Amount

STATE OF MISSOURI

May Session of the April Adjourned

Term. 20 23

County of Boone

ea.

16th

day of

May

20 23

the following, among other proceedings, were had, viz:

In the County Commission of said county, on the

Now on this day, the County Commission of the County of Boone does hereby approve the attached Computer and Peripheral Surplus Disposal.

Done this 16th day of May 2023.

ATTEST:

Brianna L. Lennon

Clerk of the County Commission

Kip Kendrick

Presiding Commissioner

Justin Aldred

District I Commissioner

Janet M. Thompson

DATE: 04/04/2023	FIXI	ED ASSET TAG NUMBER: 00017972
DESCRIPTION:	EPSON BRIGHTLINK 455WI PROJECTOR	RECEIVED
REQUESTED MEANS	OF DISPOSAL:	APR 1 2 2023
	ON:	BOONE COUNTY 2
CONDITION OF ASSI	ET: PURCHASE DATE	
REASON FOR DISPO	SITION: REPLACEMENT/NO LONGER N	EEDED COP
DESIRED DATE FOR	ASSET REMOVAL TO STORAGE: asap in	gc rm 123
IF YES, ATTACH DO	ASED WITH GRANT FUNDING? YES NO CUMENTATION SHOWING FUNDING ACUNTY COUNSELOR O SIGNATURE:	SENCY'S PERMISSION TO DISPOSE OF ASSET.
	BIGINITORE.	Service
<u>AUDITOR</u>		G/L ACCOUNT FOR PROCEEDS 1190-38
ORIGINAL ACQUISI	TION DATE 2012/10/03	G/L ACCOUNT FOR PROCEEDS
ORIGINAL ACQUISI	TION AMOUNT <u>1,793.24</u>	
ORIGINAL FUNDING	SOURCE 2782	
ACCOUNT GROUP 1	603	
COUNTY COMMISS	ION / COUNTY CLERK	
APPROVED DISPOSA	AL METHOD:	
TRANSFER	DEPARTMENT NAME	NUMBER
	LOCATION WITHIN DEPARTMENT_	
	INDIVIDUAL	
TRADE	AUCTIONSEALED B	IDS
OTHER E	XPLAIN	
COMMISSION ORDED DATE APPROVED SIGNATURE	TR NUMBER 223-2023	

Request for Disposal/Transfer of County Property Complete, sign, and return to Auditor's Office

Date: 03/07/2023	Fixed Asset	Tag Number:		
Description of Asset: 7 monitor stands				RECEIVED
Requested Means of Disposal: Sell [Other Information (Serial number, etc.):	Trade-In	⊠Recycle/Trash	Other, Explain:	APR 1 4 2023 BOONE COUNTY AUDITOR
Condition of Asset: purchase date			aca	OPY
Reason for Disposition: no longer neede	d/replacemer	nt	UII V	
Location of Asset and Desired Date for F	Removal to St	torage: asap in gc rr	m 123	
Was asset purchased with grant funding? If "YES", does the grant impose res If yes, attach documentation dem Dept Number & Name: 1251 sheriff	triction and/	or requirements per	gency's restrictions at	JYES NO pd/or requirements.
To be Completed by: AUDITOR	114			1190-2020
Original Acquisition Date/ Original Acquisition Amount Original Funding Source			nt for Proceeds	110 3036 (w
Account Group	\/			
To be Completed by: COUNTY COM	IMISSION	/ COUNTY CLE	<u>RK</u>	and and and the set on the set on the set on the set of
Approved Disposal Method:				
Transfer Department Na	me		Number	
Location within	Department			
Individual				
TradeAuction	3	_Sealed Bids		
Other Explain				
Commission Order Number 223	3-202	3		
Date Approved 5.14. 5 Signature	7023			

 $S:\label{lem:counting} S:\label{lem:counting} S:\label{lem:countin$ Revised: September 2016

RECEIVED

BOONE COUNTY

MAY 01. 2023

DATE: 04/18/2023		FIXE	ED ASSET TAG NUM	BEK: 00020201	
DESCRIPTION:	HP Z24NQ MONITOR LCD 24 INCH				
REQUESTED MEANS	OF DISPOSAL:			(CC	PY
OTHER INFORMATIO	DN:				
CONDITION OF ASSE	T: PURCHASE DATE				
REASON FOR DISPOS	SITION: REPLACEMENT/NO	LONGER N	EEDED		
DESIRED DATE FOR	ASSET REMOVAL TO STORA	GE: asap ir	gc rm 123		
IF YES, ATTACH DO	SED WITH GRANT FUNDING CUMENTATION SHOWING FU	UNDING AC	() 11h	N TO DISPOSE OF A	SSET.
DEPARTMENT: 911/	JOINT COMM OPERA SIGN	NATURE:	201101		
AUDITOR				27/	An 7 (
ORIGINAL ACQUISIT	TON DATE 2016/09/09		G/L ACCOUNT FO	R PROCEEDS 2	<u> </u>
ORIGINAL ACQUISIT	TION AMOUNT <u>262.08</u>				
ORIGINAL FUNDING	SOURCE 2790				
ACCOUNT GROUP 1	603				
COUNTY COMMISSI	ION / COUNTY CLERK				
APPROVED DISPOSA	L METHOD:				
TRANSFER	DEPARTMENT NAME		N	JMBER	
	LOCATION WITHIN DEPA	RTMENT			
	INDIVIDUAL				
TRADE	AUCTION	_SEALED B	IDS		
OTHER EX	KPLAIN				
COMMISSION ORDER	R NUMBER 223- 8	23			
DATE APPROVED	R NUMBER 223-3 155.116.2023				
SIGNATURE	r/w				

RECEIVED

BOONE COUNTY

MAY-01 2023

BOONE COUNTY AUDITOR

DATE: 04/18/2023	FIXED AS	SSET TAG NUMBER: 00021875
DESCRIPTION;	HP P232 MONITOR LCD 23 INCH	s
REQUESTED MEAN	S OF DISPOSAL:	-3/
OTHER INFORMATI	ON:	©COPY
CONDITION OF ASS	ET: PURCHASE DATE	
REASON FOR DISPO	SITION: NO LONGER NEEDED/REPLACEMEN	NT
DESIRED DATE FOR	ASSET REMOVAL TO STORAGE: asap in gc rr	n 123
IF YES, ATTACH DO	ASED WITH GRANT FUNDING? YES NO OCUMENTATION SHOWING FUNDING AGENCY	Y'S PERMISSION TO DISPOSE OF ASSET.
DEPARTMENT: 911	JOINT COMM OPERA SIGNATURE:	
<u>AUDITOR</u>		200
ORIGINAL ACQUIST	ΠΟΝ DATE 2017/04/10 G/L	ACCOUNT FOR PROCEEDS 2005
ORIGINAL ACQUISI	TION AMOUNT 123.56	(
ORIGINAL FUNDING	G SOURCE 2790	\
ACCOUNT GROUP	603	
COUNTY COMMISS	SION / COUNTY CLERK	
APPROVED DISPOSA	AL METHOD:	
TRANSFER	DEPARTMENT NAME	NUMBER
	LOCATION WITHIN DEPARTMENT	
	INDIVIDUAL	
TRADE	AUCTIONSEALED BIDS	
OTHER E	XPLAIN	
COMMISSION ORDE	R NUMBER 223 - 2023	
DATE APPROVED	S.14. 2023	
SIGNATURE	Plan	

DATE: 04/05/2023		FIXI	ED ASSET TAG NUMBI	ER: 00020385
DESCRIPTION:	HP Z24NQ MONITOR LCD 24 INCH			
REQUESTED MEANS	OF DISPOSAL:			COPY
OTHER INFORMATIO	N:			RECTION
CONDITION OF ASSET	T: PURCHASE DATE			WE CELLED !
REASON FOR DISPOSE	TION: NO LONGER NEED	ED/REPLAC	EMENT	MAY 01 2023
DESIRED DATE FOR A	SSET REMOVAL TO STORA	AGE: ASAP	IN GC RM 123	BOOK
IF YES, ATTACH DOO	SED WITH GRANT FUNDING CUMENTATION SHOWING F DINT COMM OPERA SIG	FUNDING AC	11111	TO DISPOSE OF ASSET.
AUDITOR				
ORIGINAL ACQUISITI	ON DATE 2016/09/09		G/L ACCOUNT FOR I	PROCEEDS 2700-3836
ORIGINAL ACQUISIT	ON AMOUNT 262.08			
ORIGINAL FUNDING	SOURCE 2790			
ACCOUNT GROUP 16	03			
COUNTY COMMISSION	ON / COUNTY CLERK			
APPROVED DISPOSAL	METHOD:			
TRANSFER	DEPARTMENT NAME		NUM	BER
	LOCATION WITHIN DEPA	RTMENT		
	INDIVIDUAL	· · · · · · · · · · · · · · · · · · ·		
TRADE	AUCTION	_SEALED BI	DS	
OTHER EXP	LAIN			
*	NUMBER 223-3 5.14.20,23	3023		

DATE: 04/18/2023	FIXED ASSET TAG NUMBER: 00020343
DESCRIPTION:	HP Z24NQ MONITOR LCD 24 INCH OF DISPOSAL: MAY 01 2023'
REQUESTED MEANS	OF DISPOSAL:
OTHER INFORMATION	BOONE 2023
CONDITION OF ASSET	PURCHASE DATE
REASON FOR DISPOSI	TION: NO LONGER NEEDED/REPLACEMENT
DESIRED DATE FOR A	SSET REMOVAL TO STORAGE: asap - in gc rm 123
IF YES, ATTACH DOC	ED WITH GRANT FUNDING? YES NO UMENTATION SHOWING FUNDING AGENCY'S PERMISSION TO DISPOSE OF ASSET.
DEPARTMENT: 911/J	DINT COMM OPERA SIGNATURE:
AUDITOR	2700 2020
ORIGINAL ACQUISITION	ON DATE 2016/09/09 G/L ACCOUNT FOR PROCEEDS // O/S
ORIGINAL ACQUISITI	ON AMOUNT <u>262.08</u>
ORIGINAL FUNDING	SOURCE 2790
ACCOUNT GROUP 16	03
COUNTY COMMISSIO	N / COUNTY CLERK
APPROVED DISPOSAL	METHOD:
TRANSFER	DEPARTMENT NAMENUMBER
	LOCATION WITHIN DEPARTMENT
	INDIVIDUAL
TRADE	AUCTIONSEALED BIDS
OTHER EXP	LAIN
COMMISSION ORDER DATE APPROVED	5.16.0023 P/

DATE: 05/01/2023		FIXED ASSET TAG NUMBER: 0002040	12
DESCRIPTION:	HP Z24NQ MONITOR LCD 24 INCH		RECEI
REQUESTED MEANS	OF DISPOSAL:		MAY 01 20
OTHER INFORMATIO	N:	A 10.	J AUDITOR
	T: PURCHASE DATE	-	
REASON FOR DISPOS	ITION: REPLACEMENT/NO LONG	ER NEEDED (C)C	OPY
DESIRED DATE FOR A	asset removal to storage: $\not igg igg $	SAP-INGC RM123	
IF YES, ATTACH DOO	CUMENTATION SHOWING FUNDING	G AGENCY'S PERMISSION IN DISPOSE	OF ASSET.
DEPARTMENT: EME	RGENCY MGMT OPE SIGNATUR	E: COMPLE	
AUDITOR			3000000
ORIGINAL ACQUISIT	ION DATE 2016/09/09	G/L ACCOUNT FOR PROCEEDS	2700-38
ORIGINAL ACQUISIT	ION AMOUNT <u>262.08</u>		
ORIGINAL FUNDING	SOURCE 2790		
ACCOUNT GROUP 16	603		
COUNTY COMMISSI	ON / COUNTY CLERK		
APPROVED DISPOSA	L METHOD:		
TRANSFER	DEPARTMENT NAME	NUMBER	
	LOCATION WITHIN DEPARTMEN	TT	
	INDIVIDUAL		
TRADE	AUCTIONSEAL	ED BIDS	
OTHER EX	PLAIN		-
COMMISSION ORDER DATE APPROVED SIGNATURE	NUMBER <u>223-2023</u> 25.116.2023		

DATE: 03/20/2023		FIXED ASSET TAG NUMBER: 00020391
DESCRIPTION:	HP Z24NQ MONITOR LCD 24 INCH	
REQUESTED MEANS (OF DISPOSAL:	MAY 01 2023
OTHER INFORMATION	N:	WEC
CONDITION OF ASSET	PURCHASE DATE	MAY 01 2022
REASON FOR DISPOSI	TION: REPLACEMENT/NO LON	NGER NEEDED
DESIRED DATE FOR A	SSET REMOVAL TO STORAGE:	ASAP IN GC RM 123
IF YES, ATTACH DOC		ING AGENCY'S PERMISSION TO DISPOSE OF ASSET.
DEPARTMENT: 911/JC	DINT COMM OPERA SIGNAT	URE: SUI / U
AUDITOR		2240 200
ORIGINAL ACQUISITION	ON DATE 2016/09/09	G/L ACCOUNT FOR PROCEEDS 2/00 383
ORIGINAL ACQUISITI	ON AMOUNT <u>262.08</u>	_
ORIGINAL FUNDING	SOURCE 2790	_
ACCOUNT GROUP 160	03	<u> </u>
COUNTY COMMISSION	ON / COUNTY CLERK	
APPROVED DISPOSAL	METHOD:	
TRANSFER	DEPARTMENT NAME	NUMBER
	LOCATION WITHIN DEPARTM	ENT
	INDIVIDUAL	
TRADE	AUCTIONSE.	ALED BIDS
OTHER EXP	PLAIN	
COMMISSION ORDER DATE APPROVED SIGNATURE	NUMBER 223-202 5-16,2023	3
515111110111	1 1	_

DATE: 04/05/2023		FIXE	D ASSET TAG N	UMBER: 00020301	
DESCRIPTION:	HP Z24NQ MONITOR LCD 24 INCH			RE	
REQUESTED MEANS	OF DISPOSAL:			May L 20	200
OTHER INFORMATION	ON:			BOOM 7 2023	
CONDITION OF ASSI	ET: PURCHASE DATE			AUD	DI
REASON FOR DISPO	SITION; REPLACEMENT/NO	LONGER N	EEDED	1000	
DESIRED DATE FOR	ASSET REMOVAL TO STORA	GE: asap in	gc rm 123	 -	
IF YES, ATTACH DO	ASED WITH GRANT FUNDING CUMENTATION SHOWING F	UNDING AG	(/ 0/2/1/	SSION TO DISPOSE OF AS	SET.
DEPARTMENT: 911/	JOINT COMM OPERA SIG	NATURE:	30011		
AUDITOR				070	N-70)
ORIGINAL ACQUISI	TION DATE 2016/09/09		G/L ACCOUNT	FOR PROCEEDS L	<u>), 7</u> 87
ORIGINAL ACQUISI	TION AMOUNT 262.08	-			
ORIGINAL FUNDING	S SOURCE 2790				
ACCOUNT GROUP 1	603				
COUNTY COMMISS	ION / COUNTY CLERK				
APPROVED DISPOSA	AL METHOD:				
TRANSFER	DEPARTMENT NAME			_NUMBER	
	LOCATION WITHIN DEPA	RTMENT			
	INDIVIDUAL				
TRADE	AUCTION	_SEALED BI	DS		
OTHER E	XPLAIN				
COMMISSION ORDE	r number 223–2	23		¥	
DATE APPROVED_	5.16.2023				
SIGNATURE	15 M				

224-2023

STATE OF MISSOURI

ea.

May Session of the April Adjourned

Term. 20 23

County of Boone

J

16th

day of

May

20 23

the following, among other proceedings, were had, viz:

In the County Commission of said county, on the

Now on this day, the County Commission of the County of Boone does hereby approve the attached Surplus Disposal form for a 8' Nationwide Single Axle Tilt Trailer.

Done this 16th day of May 2023.

ATTEST:

Brianna L. Lennon

Clerk of the County Commission

Kip Kendrick

Presiding Commissioner

Justin Aldred

District I Commissioner

Janet M. Thompson

Request for Disposal/Transfer of County Property Complete, sign, and return to Auditor's Office

Date: 3/23/2023	Fixed Asset Tag Number: NA	
	E 8 FOOT NATIONWIDE SINGLE AXLE TILT TRAILER, THE IS NO FIXED ASSET TAG NUMBER	IIS IS NOT A COUNTY
Requested Means of	FDisposal: Sell Trade In Recycle/Trash Other, F	.xplain:
Other Information ((Serial number, etc.): NO VIN OR OWNER APPLIED NUMBER	LOCATEIRECEIVE
Condition of Asset:	SMALL TRAILER, DAMAGED, BLACK IN COLOR	MAY 0 5 2023
Reason for Dispositi	ion: COURT ORDER EVIDENCE DISPOSAL	BOONE COUNT AUDITOR
Location of Asset an	nd Desired Date for Removal to Storage: BOONE COUNTY SHE	RIFF'S OFFICE
If "YFS", does	with grant funding? TYFS MNO the grant impose restriction and/or requirements pertaining to disp documentation demonstrating compliance with the agency's restric	oosal? TYES NO
Dept Number & No	nne: BOONE CO SHERIFF'S OFFICE Signature	ale byers
To be Completed I Original Acquisition	Date G/L Account for Process	1100 1111
Original Acquisition	Amount	
Original Funding So	urce	
Account Group		
To be Completed I	by: COUNTY COMMISSION / COUNTY CLERK	
Approved Disposal	Method:	
Transfer	Department Name Nu	mber
	Location within Department	
	Individual	
Trade	Auction Sealed Bids	
Other	Explain	
Commission Order	r Number 234-2023	
Date Approved	5.16 202B	
Signature C:UsershauvershAppl Disposul.doex Revised: September 2	Section 1997 And the section of the	DABLANK Fixed Asset

IN THE CIRCUIT COURT OF BOONE COUNTY, MISSOURI

STATE OF MISSOURI,) Case No. 21BA-CV02643
Plaintiff,)) Division No. III
V.) Division No. III
UNCLAIMED PROPERTY.) ORDER
	te of Missouri, requesting an Order directing the State to r Disposition of Unclaimed Property, Pursuant to Section
Hearing on the State's Motion f	for Disposition of Unclaimed Property, Pursuant to
Section 542.301, RSMo, is set for9	/3/21 , 20 21 at 2:30 AM/PM.
The State is directed and ordere	ed to: Publish in a newspaper of general circulation in
Boone County, the following:	
"The State of Missouri has filed	l a Motion under Section 542.301, RSMo, for
disposition of unclaimed proper	rty, which is pending in the Circuit Court of Boone
County, Missouri, Division 3	, Cause No, for certain property
seized by the Boone County Sh	eriff's Department, and the hearing on disposition
of the unclaimed property shall	be held 9/3/21, 20_21 at 2:30PM
AM/PM, at the Boone County O	Courthouse, 705 E. Walnut, Columbia, MO 65201.
Any person with an interest in s	said unclaimed property may appear and be heard
as to the nature of that person's	claim to the property. A list of property is posted
at the Boone County Sheriff's I	Department and on their website at
https://www.boonecountymo.or	p/sheriff."
	COLIDERES ALOR

8/20/2021

BOONE COUNTY

Honorable Kevin Crane, Division III

19-001842	blue colored aluminum baseball bat	Unknown	Unknown	Unknown
19-001848	2 debit cards	Edwena L. Wadtananussorn	7278 Sun Crest Court	Columbia, MO. 65202
19-001902	misc childrens' clothing	Victoria Moore	423 Hickman	Centralia, Mo 65240
19-001935	black Motorola cell phone	Unknown	Unknown	Unknown
19-001953	wallet with contents	Kobie Curtis	4016 Coachman Rd.	Manhattan, KS. 66502
19-001968	small pocket knife	Jimmie Beck	7601 Hwy VV	Columbia, Mo. 65202
19-001973	D.T. wallet and contents	Daman Turner	3909 N. Oakland Gravel Rd.	Columbia, MO. 65202
19-002068	Blue colored mult-geared bicycle	Unknown	Unknown	Unknown
19-002149	cellphone	William Milford	4001 S. Pondersosa St. #7	Columbia, Mo. 65203
19-002193	silver colored machete	Robert Mctye	702 Wilkes Blvd.	Columbia, Mo. 65202
19-002319	*8 ft. single axle tilt trailer	Unknown	Unknown	Unknown
19-002338	2 license plates (559-K6P)	Kevin E. Dudley	1440 N. Dawn Dr.	Columbia, MO. 65203
19-002369	1 credit card knife	Patric Collins	5451 S. Bethel Church Rd	Columbia, MO. 65201
19-002458	Lohr brand pocket knife	Brandon Grier	6131 N Creasy Springs Rd.	Columbia, MO. 65202
19-002646	Dewalt DW703 compound miter saw sn#4149	Unknown	Unknown	Unknown
19-002817	gold colored knife	Stacy Bacon	16293 Rte. Z	Centralia, MO. 65240
19-002880	black and gray backpack w/ misc clothing and persoUnknownl items	Joseph Millar	90 Leslie Ln.	Columbia, Mo. 65202
19-002896	*Insignia flat screen tv	Unknown	Unknown	Unknown
19-003185	two black wooden sticks with "Samurai" and "Honor"	Brandon L. Jamerson	5904 N. Teresa Dr., #1A	Columbia, MO 65202
19-003185	machete w/ black handle, 22" in length	Bradley Fernandez & Brandon Jamerson	5904 N. Teresa Dr., #1A	Columbia, MO 65202
19-003185	machete w/ black rope wrapped around handle, 23" in length	Bradley Fernandez & Brandon Jamerson	5904 N. Teresa Dr., #1A	Columbia, MO 65202
19-003185	printed photos of victim and damage (provided by victim)	Bradley M. Fernandez	5904 N. Teresa Dr. #1A	Columbia, MO 65202
19-003185	broken cell phone, HUAWEI	Bradley Fernandez & Brandon Jamerson	5905 N. Teresa Dr. #1A	Columbia, MO 65202
19-003185	white 12 foot extension cord	Bradley Fernandez & Brandon Jamerson	5906 N. Teresa Dr. #1A	Columbia, MO 65202
19-003185	black piece of plastic, 18 inches long w/ Gold's Gym	Bradley Fernandez & Brandon Jamerson	5907 N. Teresa Dr. #1A	Columbia, MO 65202
19-003185	hammer	Bradley Fernandez & Brandon Jamerson	5908 N. Teresa Dr. #1A	Columbia, MO 65202
19-003185	silver chain, 25.5 inches in length	Bradley Fernandez & Brandon Jamerson	5909 N. Teresa Dr. #1A	Columbia, MO 65202
				Colombia NAO CE202
19-003185	black chain, 87 inches in length	Bradley Fernandez & Brandon Jamerson	5910 N. Teresa Dr. #1A	Columbia, MO 65202

Request for Disposal/Transfer of County Property Complete, sign, and return to Auditor's Office

Date: 05/05/2023		Fixed Asset	Tag Number: 182	85	
Description of Asset	ESPON HEIGH	T ADJUSTA	BLE CART		
Requested Means of Other Information (⊠Recycle/Trash	Other, Explain:	RECEIVED MAY 0 5 2023
Condition of Asset:					BOONE COUNTY
Reason for Dispositi	on: PURCHASE I	DATE			AUDITOR
Location of Asset an	d Desired Date for	Removal to S	itorage: NO LONGE	ER NEEDED/REPLA	CEMENT
If yes, attach Dept Number & Nat	the grant impose in documentation dome: 1126 COUNT	estriction and emonstrating c	or requirements per ompliance with the a	taining to disposal? [gency's restrictions and	
To be Completed b Original Acquisition Original Acquisition Original Funding Sou Account Group	Amount \$	0-3-12	1	nt for Proceeds	190-3836 a
To be Completed b	y: COUNTY CO	MMISSION	/ COUNTY CLE	RK	
Approved Disposal N	Method:				
Transfer	Department N	lame	(14)	Number_	
	a 2001 V			VIII	
Trade	Auction		_Sealed Bids		
Other I	Explain				
Commission Order	Number 32	4-20	023		
Date Approved_	16.20	23			
Signature	170 Kl				

S:\all\AUDITOR\Accounting Forms\editable Fixed Asset Disposal.docx Revised: September 2016

225-2023

STATE OF MISSOURI

ea.

May Session of the April Adjourned

Term. 20 23

County of Boone

J ea.

16th

day of

May

20 23

the following, among other proceedings, were had, viz:

In the County Commission of said county, on the

Now on this day, the County Commission of the County of Boone does hereby approve the Budget Amendment for Department 2047 for the Hallsville Parking Lot Overlay.

Done this 16th day of May 2023.

ATTEST:

Brianna L. Lennon

Clerk of the County Commission

Kip Kendrick

Presiding Commissioner

Justin Aldred

District I Commissioner

Janet M. Thompson

BOONE COUNTY, MISSOURI REQUEST FOR BUDGET AMENDMENT RECEIVED

1/1/23

Dept		MAY 0 1 2023			FOR AUDITORS USE	
Dept		вс	OONE COUNTY	(Use whole S Transfer From Decrease	amounts) Transfer To Increase	
	Account	Dept Name	Account Name	рестемве	Increase	
2047	71100	R&B Facilities Maint & Custo	odl Outsourced Services		133,010	
2017	71100					
		+				
escribe	the circums	tances requiring this Budget A	Amendment. Please address an	y budgetary impact for the re	133,01 mainder of this	
ar and	eubsequent	years. (Lise an attachment if	Amendment. Please address an necessary): y (780 E Hwy 124), Item was in	y budgetary impact for the re	mainder of thi	
ar and	subsequent ing lot mill an	years. (Use an attachment if not overlay for Hallsville Facilit	necessary):	y budgetary impact for the re	mainder of this	
ar and	subsequent ing lot mill an	years. (Use an attachment if nd overlay for Hallsville Facility Pacific Pacifi	necessary): y (780 E Hwy 124), Item was in	by budgetary impact for the relative tends of the relative tends o	mainder of this	
ar and dd park	subsequent ing lot mill ar	years. (Use an attachment if nd overlay for Hallsville Facility of the Hall	necessary):	by budgetary impact for the relative tently omitted for FY 20	mainder of this	
ear and dd parki	subsequent ing lot mill ar	years. (Use an attachment if nd overlay for Hallsville Facility questing Official TO BE Covency schedule is attached.	necessary): y (780 E Hwy 124). Item was in	by budgetary impact for the relative tends of the relative tends o	mainder of this	
ear and dd parki	subsequent ing lot mill ar	years. (Use an attachment if nd overlay for Hallsville Facility of the Hall	necessary): y (780 E Hwy 124). Item was in	in budgetary impact for the relative tently omitted for FY 20 FICE	mainder of this	
ear and dd parki	subsequent ing lot mill an	years. (Use an attachment if nd overlay for Hallsville Facility questing Official TO BE Covency schedule is attached.	necessary): y (780 E Hwy 124). Item was in	in budgetary impact for the relative tently omitted for FY 20 FICE	mainder of this	
ear and dd parki	A fund-sol	years. (Use an attachment if nd overlay for Hallsville Facility questing Official TO BE Covency schedule is attached.	necessary): y (780 E Hwy 124). Item was in	in budgetary impact for the relative tently omitted for FY 20 FICE	mainder of this	
ear and dd parki	A fund-sol	years. (Use an attachment if not overlay for Hallsville Facility of the Parking o	necessary): y (780 E Hwy 124). Item was in	ey budgetary impact for the relative tently omitted for FY 20 FICE Agenda Auditor	mainder of this	
ear and dd parki	A fund-sol	years. (Use an attachment if not overlay for Hallsville Facility of the Parking o	OMPLETED BY AUDITOR'S OF	in budgetary impact for the relative tently omitted for FY 20 FICE	mainder of this	

Budget Amendment.

At the first reading, the Commission sets the Public Hearing date (at least 10 days hence) and instructs the County Clark to provide at least 5 days public notice of the Public Hearing. NOTE: The 10-day period may not be waived.

The Budget Amendment may not be approved prior to the Public Hearing

Heather Acton

From:

Greg Edington

Sent:

Monday, May 1, 2023 9:53 AM

To: Subject: Heather Acton FW: Contact info

Attachments:

Aerial.png

Heather,

Please see below.

Thanks, Greg

From: Greg Edington

Sent: Tuesday, September 13, 2022 10:38 AM

To: Bradley McNear < BMcNear@boonecountymo.org>

Subject: FW: Contact info

Bradley,

Finally got the estimate for the for the Hallsville facility parking lot project (Capital R&R). Gave the Commissioners a heads up during the budget presentation but did not have a cost for FY 2023. The only other estimate that is outstanding is for the Tom Bass Rd. Salt facility repair/maintenance project. I think that PW Architects will get me something by the end of the week.

Thank you, Greg

From: Jason Knipp < iason@christensenasphalt.com >

Sent: Thursday, September 8, 2022 5:00 PM

To: Greg Edington < GEdington@boonecountymo.org>

Subject: Re: Contact info

CAUTION: This email originated outside of boonecountymo.org. ONLY use links and attachments which are familiar.

On 8/29/2022 8:51 AM, Greg Edington wrote:

Mobile 573-228-1147

Greg Edington, Director
Boone County Government, Missouri
Road & Bridge Department
5551 S Tom Bass Rd., Columbia MO 65201

Tel: 573-449-8515 Fax: 573-875-1602 gedington@boonecountymo.org

http://www.showmeboone.com

Greg,

I got out to the road and bridge building off 124 earlier today and took a look around. Here are the repairs I used for putting together some budget figures (I've included a map that shows the areas as well):

Parking around the north building: mill existing asphalt 2-inch average depth and overlay with 2-inches of asphalt. Estimated 1,525 sq. yds.

Remaining existing asphalt (excludes surface under the salt dome): mill existing asphalt 4-inch average depth and overlay with 4-inches of asphalt. Estimated 8,990 sq. yds.

Full-depth repair, approximately 200' x 32' area along the west edge of the salt dome: excavate 16 inches of material, install 8 inches of base rock and 8 inches of asphalt. Estimated 715 sq. yds. which is part of the 8,990 sq. yds. for the 4-inch mill and overlay. I was on the fence on digging this area out. 4-inch mill and fill might be ok for this but who knows what would happen if you put our 8-ft mill on it.

Here are the budget numbers I came up with:

Milling: 10,515 sq. yds. @ \$3.50 per sq. yd. = \$36,800

Paving: estimated 2,200 tons asphalt @ \$90/ton = \$198,000 (comes out to 10,515 sq. yds. @ \$18.83 per sq. yd.)

Full-depth repair: 715 sq. yds. @ \$75.00 per sq. yd. = \$53,625

Tack @ 0.20 gal per sq. yd.: 2,100 gal @ \$4.00 per gal = \$8,400

I figured everything as prevailing wage and tax-exempt. We'd probably sharpen the pencil a bit if we were bidding this tomorrow, but hopefully this information is helpful. Don't hesitate to give me a call if you'd like to talk through any of my thoughts on the repairs or dollar amounts. Apologies again for the delay on this. Thanks.

Jason

Jason Knipp Christensen Construction Company

E-rallijesiožchristonsen aspralt. Tor

Office: (573)814-3308 Cell: (573)999-0946

SUBLSCR BOONE SUBSIDIARY LEDGER INC	QUIRY MAIN SCREEN 5/01/23 12:27:20
Year <u>2023</u>	Original Appropriation 4,380.00
Dept 2047 R&B FACILITIES MAINT & CUSTODI	L Revisions
Acct 71100 OUTSOURCED SERVICES	Original + Revisions 4,380.00
Fund 204 ROAD & BRIDGE FUND	Expenditures
	Encumbrances133,009.90
Class/Account A ACCOUNT	Actual To Date133,009.90
Account Type <u>E</u> EXPENSE	Remaining Balance 128,629.90-
Normal Balance <u>D</u> <u>DEBIT</u>	Shadow Balance 128,629.90-
Transaction Code Effective Date	Process Date
Code Effective Description	Orig Document Amount
22 1/01/2023 ***** ORIGINAL BUDGET	****** 2023 1723 4,380.00-
70 4/28/2023 CHRISTENSEN CONSTRUCTION	ON COMPA 2023 171 120,918.09
70 4/28/2023 CHRISTENSEN CONSTRUCTION	ON COMPA 2023 171 12,091.81

Bottom

F2=Key Scr F3=Exit F6=Prd Breakdowns F7=Trans F8=View Doc F9=Budget

226 -2023

STATE OF MISSOURI

May Session of the April Adjourned

Term. 20 23

County of Boone

ea.

16th

day of

May

20 23

the following, among other proceedings, were had, viz:

In the County Commission of said county, on the

Now on this day, the County Commission of the County of Boone does hereby acknowledge that Boone County Office of Emergency Management received permission from Resource Management to place an Outdoor Warning Siren within the Boone County Right-of-Way at the following locations.

- 1. High Point Lane & Cresskill Dr.
- 2. Howard Orchard Road & Sedgwick Dr.
- 3. O'Rear Road & N. Lisa Dr.

Done this 16th day of May 2023.

ATTEST:

Brianna L. Lennon

Clerk of the County Commission

Kip Kendrick

Presiding Commissioner

Justin Aldred

District I Commissioner

Janet M. Thompson

Application for Boone County Right of Way Work Permits Permit for Excavation in Boone County Public Right of Way

■ INDIVIDUAL PERM□ SPECIAL PERMIT	TT .	Boone County Resource Management 801 E. Walnut, Room 315 Columbia, MO 65201 573-886-4339 / 573-886-4340 Fax
Name of Applicant:	Boone County Office of Emergency Mangement	Date 03/22/2023
Address:	2145 County Drive	
	Columbia, Missouri 65202	
Telephone:	573-554-7900 Fax: 573-442-382	E-MAIL ADDRESS:
Signature of Applicant	-	ckelley@boonecount
Open Cut Roadway 1	orm the following described work / activition Bore Roadway Excavation Trench	ies with Boone County Right of Way: Other
	is having their outdoor siren contractor Install a type 2 utility pole	
on the easiside of High Point Lane just so	uth of Cresskill Drive Columbia, Missouri 65203. See attached o	documents: map/pholo(s)
Asph Conc Chip Grave A \$150.00 Deposit is require In the event injury or damage employees, or contractors, and	rete & Seal el red for all Individual Permits before Ap to persons or private property should occur as as a condition to issuance of this permit, the ap	s a result of the above work by permittee, its agents,
contractors, harmless from any or anything done in or associate under authority of this permit work within county maintained as a result of the above work at to final completion of the work the beginning of the work. All Approved, Permit # Conditions of Permit #	loss of any character whatsoever that may arised within the working vicinity of the construction is shall comply with all regulations and policity road right of ways. The permittee further agree athorized under this permit shall be restored to and disturbed areas shall be restored to a conditional fraction of the control must meet MUTCD. Issued 8-413 This Permit will	Boone County, its officers, employees, agents, and se from any of the work performed under this permit, ation area. The permittee agrees that work performed ses adopted by Boone County concerning use of and ses that driveways and/or property entrances disturbed a usable condition by the end of each work day prior ition similar to or better than that in existence prior to expire:
Contact	to coordinate activity.	
Special Conditions	•	
Denied -		
	Authorized Rep	Austin 3/28/23 resentative Date

Highpoint and Cresskill Drive proposed outdoor warning siren site, see below red "X" on photo below.





Photo above with white stake in the ground identifies where the outdoor warning siren is proposed to be placed on High Point Lane near Cresskill Drive.

Boone County Resource Management

Keith Austin
Chief Construction Inspector



801 E. Walnut, Room 315 Columbia MO 65201-7730 Phone (573) 886-4339 Fax (573) 886-4340

E-mail: kaustin@boonecountymo.org

Attn: Utility Service Provider Contractor / Installation Contractor

Re: Boone County Right of Way Installation Terms and Conditions

The following is a list of Boone County right of way utility installations requirements and utility service providers / installation contractor responsibilities:

- Boone County reserves the right to deny a utility service provider access to the road right of way for the purposes of utility installation when deemed necessary.
- Any utility which is located within the Boone County Road Right of Way and not covered by a pre-existing easement that is found to conflict with road improvements or maintenance will be relocated at the expense of the utility provider.
- This permit approves installations within the Boone County road right of way only.
- It is the responsibility of the utility service provider / installation contractor to verify road right of way widths and locations.
- Boone County is not responsible for installations or damages that occur outside of the Boone County road right of way.
- It is the responsibility of the utility service provider / installation contractor to verify the location of all other utilities found within the road right of way.
- Platted utility easement must be used where available.
- It is the responsibility of the utility service provider / installation contractor to provide all necessary warnings in order to protect the traveling public (i.e.: signage, barricades, fencing, flaggers, etc.).
- Any above ground utility installations may not be installed in a manner that may obstruct the line of site of drivers entering a County maintained roadway. This applies to intersecting roadways and driveways.
- Any above ground utility installations such as poles, cabinets, pedestals must be installed in the backslope of any adjacent roadway ditching so drainage and maintenance of drainage facilities are not obstructed.
- Any above ground utility such as poles, cabinets, pedestals must be place as far from the
 edge of the roadway as possible in order to mitigate the potential for the traveling public
 to come in contact with such facilities.

- Any buried utility accesses (i.e.: valve inverts, junction boxes, vaults, etc.) shall be installed in a manner which does not impede roadway drainage system and allows for the maintenance of this system.
- All underground utilities which are to cross County maintained drainage structures (i.e.: culverts, junctions, inlets, etc.) should be installed a minimum of 18" below the flowline of the structure.
- Longitudinal linear utility installations are not allowed within the driving surface of Boone County maintained roadways.
- It is the responsibility of the utility service provider / installation contractor to restore all disturbed areas to original condition. This includes, but is not limited to grading of drainage, shaping of slopes, fencing repair, lime, fertilizer, seeding and mulching.
- All linear utility installations outside of the road surface must be installed to a minimum depth of 30".
- All linear utility installations outside of the road surface must be installed in the back slope of any ditching.
- Utility installations within the County maintained roadway must be installed to a minimum depth of 24".
- All utilities must cross County maintained roadways perpendicular (90-degree angle) to direction of traffic.
- All excavations within a County maintained road surface must be approved by Boone County.
- All roadway closures require a traffic control plan and must be approved by Boone County.
- All excavations that occur within a County maintained road surface must be backfilled with 1" minus rock (or an approved equal). Backfill material must be placed in lifts no greater that 8" and compacted in place.
- The roadway surface must be replaced as per the direction of the assigned Boone County Construction Inspector.
- It is the responsibility of the utility service provider / installation contractor to address any settlement of excavations in a timely manner.

If for any reason there are questions regarding the Boone County right of way permitting process or the terms and conditions stated above, please e-mail me at kaustin@boonecountymo.org or contact the Boone County Office of Resource Management at (573)886-4339.

Sincerely,

Keith Austin

Boone County Resource Management

Chief Construction Inspector

Keith Aughor

STATE OF MISSOURI

February Session of the January Adjourned

Term. 20

23

County of Boone

In the County Commission of said county, on the

2nd

day of

February

20 23

the following, among other proceedings, were had, viz:

Now on this day, the County Commission of the County of Boone does hereby <u>approve</u> the Office of Emergency Management request to pursue securing a Boone County Right of Way Permit to place an outdoor warning siren in the county's right of way on Cresskill Drive near High Point Lane in Columbia, Missouri, Boone County.

Done this 2nd day of February 2023.

ATTEST:

Brianna L. Lennon

Clerk of the County Commission

Kip Kendrick

Presiding Commissioner

Instin Aldred

District I Commissioner

Janet M. Thompson

Application for Boone County Right of Way Work Permits Permit for Excavation in Boone County Public Right of Way

■ INDIVIDUAL PERM□ SPECIAL PERMIT	IT	Boone County Resource Management 801 E. Walnut, Room 315 Columbia, MO 65201 573-886-4339 / 573-886-4340 Fax		
Name of Applicant: Address:	Boone County Office of Emergency Mangement 2145 County Drive	Date 03/22/2023	Date 03/22/2023 E-MAIL ADDRESS: ckelley@boonecountymo.ord	
Telephone: Signature of Applicant	Columbia, Missouri 65202 573-554-7900 Fax: 573-442-3	E-MAIL ADDRESS:		
Requests permission to perf Open Cut Roadway	orm the following described work / activ Bore Roadway Excavation Trenct	vities with Boone County Right of Way:	f	
	is having their outdoor siren contractor install a type 2 utility p at the intersection of Sedgwick Drive Columbia, Missouri 652			
Subdivision Name: N/A Type of Road: Curb Asph Conc Chip Grave A \$150.00 Deposit is requir In the event injury or damage employees, or contractors, and injury or damage as opposed to contractors, harmless from any or anything done in or associate under authority of this permit work within county maintained as a result of the above work at to final completion of the work the beginning of the work. All Approved, Permit # Conditions of Permit #	Red for all Individual Permits before A to persons or private property should occur as a condition to issuance of this permit, the o Boone County, and agrees to save and ho loss of any character whatsoever that may are definition within the working vicinity of the construction is shall comply with all regulations and political road right of ways. The permittee further agraphorized under this permit shall be restored to a contraffic Control must meet MUTCD. This Permit within the permit within the restored to a contraffic Control must meet MUTCD.	as a result of the above work by permittee, its ag applicant agrees to and shall be responsible for all old Boone County, its officers, employees, agents, rise from any of the work performed under this peruction area. The permittee agrees that work perforices adopted by Boone County concerning use of trees that driveways and/or property entrances disture a usable condition by the end of each work day addition similar to or better than that in existence primiting the property in the end of each work day addition similar to or better than that in existence primiting the property in the end of each work day addition similar to or better than that in existence primiting the end of each work day addition similar to or better than that in existence primiting the end of each work day and end of each work day and end of each work day and end end end end end end end end end e	such s, and ermit, rmed f and urbed prior ior to	
Contact Special Conditions	-			
Denied -				
-	Meshh Authorized Re	Asten 3/28/1 presentative Date	23	

Date

Photo below with the red "X" indicates where the proposed outdoor warning siren will be placed.




Photo below with the white stake indicates the proposed placement outdoor warning siren site on Howard Orchard near Sedgewick Drive.



Boone County Resource Management

Keith Austin
Chief Construction Inspector



801 E. Walnut, Room 315 Columbia MO 65201-7730 Phone (573) 886-4339 Fax (573) 886-4340

E-mail: kaustin@boonecountymo.org

Attn: Utility Service Provider Contractor / Installation Contractor

Re: Boone County Right of Way Installation Terms and Conditions

The following is a list of Boone County right of way utility installations requirements and utility service providers / installation contractor responsibilities:

- Boone County reserves the right to deny a utility service provider access to the road right of way for the purposes of utility installation when deemed necessary.
- Any utility which is located within the Boone County Road Right of Way and not covered by a pre-existing easement that is found to conflict with road improvements or maintenance will be relocated at the expense of the utility provider.
- This permit approves installations within the Boone County road right of way only.
- It is the responsibility of the utility service provider / installation contractor to verify road right of way widths and locations.
- Boone County is not responsible for installations or damages that occur outside of the Boone County road right of way.
- It is the responsibility of the utility service provider / installation contractor to verify the location of all other utilities found within the road right of way.
- Platted utility easement must be used where available.
- It is the responsibility of the utility service provider / installation contractor to provide all necessary warnings in order to protect the traveling public (i.e.: signage, barricades, fencing, flaggers, etc.).
- Any above ground utility installations may not be installed in a manner that may obstruct the line of site of drivers entering a County maintained roadway. This applies to intersecting roadways and driveways.
- Any above ground utility installations such as poles, cabinets, pedestals must be installed in the backslope of any adjacent roadway ditching so drainage and maintenance of drainage facilities are not obstructed.
- Any above ground utility such as poles, cabinets, pedestals must be place as far from the edge of the roadway as possible in order to mitigate the potential for the traveling public to come in contact with such facilities.

- Any buried utility accesses (i.e.: valve inverts, junction boxes, vaults, etc.) shall be installed in a manner which does not impede roadway drainage system and allows for the maintenance of this system.
- All underground utilities which are to cross County maintained drainage structures (i.e.: culverts, junctions, inlets, etc.) should be installed a minimum of 18" below the flowline of the structure.
- Longitudinal linear utility installations are not allowed within the driving surface of Boone County maintained roadways.
- It is the responsibility of the utility service provider / installation contractor to restore all disturbed areas to original condition. This includes, but is not limited to grading of drainage, shaping of slopes, fencing repair, lime, fertilizer, seeding and mulching.
- All linear utility installations outside of the road surface must be installed to a minimum depth of 30".
- All linear utility installations outside of the road surface must be installed in the back slope of any ditching.
- Utility installations within the County maintained roadway must be installed to a minimum depth of 24".
- All utilities must cross County maintained roadways perpendicular (90-degree angle) to direction of traffic.
- All excavations within a County maintained road surface must be approved by Boone County.
- All roadway closures require a traffic control plan and must be approved by Boone County.
- All excavations that occur within a County maintained road surface must be backfilled with 1" minus rock (or an approved equal). Backfill material must be placed in lifts no greater that 8" and compacted in place.
- The roadway surface must be replaced as per the direction of the assigned Boone County Construction Inspector.
- It is the responsibility of the utility service provider / installation contractor to address any settlement of excavations in a timely manner.

If for any reason there are questions regarding the Boone County right of way permitting process or the terms and conditions stated above, please e-mail me at kaustin@boonecountymo.org or contact the Boone County Office of Resource Management at (573)886-4339.

Sincerely,

Keith Austin

Boone County Resource Management

Chief Construction Inspector

Weith Aughor

Application for Boone County Right of Way Work Permits Permit for Excavation in Boone County Public Right of Way

■ INDIVIDUAL PERM□ SPECIAL PERMIT	IT		Boone County Resource Management 801 E. Walnut, Room 315 Columbia, MO 65201 573-886-4339 / 573-886-4340 Fax	
Name of Applicant: Address:	Boone County Office of Emergency Mangement 2145 County Drive Columbia, Missouri 65202		Da	ate 03/22/2023
Telephone: Signature of Applicant	573-554-7900	Fax: 573-442-382	8 E-	MAIL ADDRESS: ckelley@boonecounty
Requests permission to perf	form the following des Bore Roadway [] Exc	cribed work / activit cavation Trench	ies with Boone Cou Other	unty Right of Way:
Describe: The Boone County OEM 6350 East O'Rear Road Columbia, Misso			with an outdoor warning sire	n attached to it near the address of
Address of Work: noar 6350	E. O'Rear Road	Sketch Area:		
A \$150.00 Deposit is required. A \$150.00 Deposit is required. In the event injury or damage employees, or contractors, and injury or damage as opposed to contractors, harmless from any or anything done in or associate work within county maintained as a result of the above work at the beginning of the work. All the beginning of the work.	rete & Seal el red for all Individual to persons or private pr as a condition to issuand o Boone County, and a loss of any character wi ted within the working wi is shall comply with all road right of ways. The athorized under this perr and disturbed areas shall Traffic Control must me Issued 8-41L nit: Above construction of Individual areas and the search of the	poperty should occur as the of this permit, the algrees to save and hold hatsoever that may arisolicinity of the construction	s a result of the above plicant agrees to and I Boone County, its see from any of the westion area. The permites adopted by Boone es that driveways and a usable condition by ition similar to or better than accordance wintions, effective dat	we work by permittee, its agents, and officers, employees, agents, and ork performed under this permit, aftee agrees that work performed a County concerning use of and after property entrances disturbed by the end of each work day prior ter than that in existence prior to
Denied -				
	_	Keith Authorized Ren	AS Am	3/28/23 Date

Photo below with the red "X" indicates the location for the proposed outdoor warning siren site on O'Rear road.






Photo above has a white stake in the ground that indicates the proposed location for the outdoor warning siren site on O'Rear Road.

Boone County Resource Management

Keith Austin
Chief Construction Inspector



801 E. Walnut, Room 315 Columbia MO 65201-7730 Phone (573) 886-4339 Fax (573) 886-4340

E-mail: kaustin@boonecountymo.org

Attn: Utility Service Provider Contractor / Installation Contractor

Re: Boone County Right of Way Installation Terms and Conditions

The following is a list of Boone County right of way utility installations requirements and utility service providers / installation contractor responsibilities:

- Boone County reserves the right to deny a utility service provider access to the road right of way for the purposes of utility installation when deemed necessary.
- Any utility which is located within the Boone County Road Right of Way and not
 covered by a pre-existing easement that is found to conflict with road improvements or
 maintenance will be relocated at the expense of the utility provider.
- This permit approves installations within the Boone County road right of way only.
- It is the responsibility of the utility service provider / installation contractor to verify road right of way widths and locations.
- Boone County is not responsible for installations or damages that occur outside of the Boone County road right of way.
- It is the responsibility of the utility service provider / installation contractor to verify the location of all other utilities found within the road right of way.
- Platted utility easement must be used where available.
- It is the responsibility of the utility service provider / installation contractor to provide all necessary warnings in order to protect the traveling public (i.e.: signage, barricades, fencing, flaggers, etc.).
- Any above ground utility installations may not be installed in a manner that may obstruct
 the line of site of drivers entering a County maintained roadway. This applies to
 intersecting roadways and driveways.
- Any above ground utility installations such as poles, cabinets, pedestals must be installed in the backslope of any adjacent roadway ditching so drainage and maintenance of drainage facilities are not obstructed.
- Any above ground utility such as poles, cabinets, pedestals must be place as far from the edge of the roadway as possible in order to mitigate the potential for the traveling public to come in contact with such facilities.

- Any buried utility accesses (i.e.: valve inverts, junction boxes, vaults, etc.) shall be installed in a manner which does not impede roadway drainage system and allows for the maintenance of this system.
- All underground utilities which are to cross County maintained drainage structures (i.e.: culverts, junctions, inlets, etc.) should be installed a minimum of 18" below the flowline of the structure.
- Longitudinal linear utility installations are not allowed within the driving surface of Boone County maintained roadways.
- It is the responsibility of the utility service provider / installation contractor to restore all disturbed areas to original condition. This includes, but is not limited to grading of drainage, shaping of slopes, fencing repair, lime, fertilizer, seeding and mulching.
- All linear utility installations outside of the road surface must be installed to a minimum depth of 30".
- All linear utility installations outside of the road surface must be installed in the back slope of any ditching.
- Utility installations within the County maintained roadway must be installed to a minimum depth of 24".
- All utilities must cross County maintained roadways perpendicular (90-degree angle) to direction of traffic.
- All excavations within a County maintained road surface must be approved by Boone County.
- All roadway closures require a traffic control plan and must be approved by Boone County.
- All excavations that occur within a County maintained road surface must be backfilled with 1" minus rock (or an approved equal). Backfill material must be placed in lifts no greater that 8" and compacted in place.
- The roadway surface must be replaced as per the direction of the assigned Boone County Construction Inspector.
- It is the responsibility of the utility service provider / installation contractor to address any settlement of excavations in a timely manner.

If for any reason there are questions regarding the Boone County right of way permitting process or the terms and conditions stated above, please e-mail me at kaustin@boonecountymo.org or contact the Boone County Office of Resource Management at (573)886-4339.

Sincerely,

Keith Austin

Boone County Resource Management

Chief Construction Inspector

Weith Aughn

CERTIFIED COPY OF ORDER

54 -2023

STATE OF MISSOURI

February Session of the January Adjourned

Term. 20

County of Boone

ea.

2nd

day of

February

20 23

23

the following, among other proceedings, were had, viz:

In the County Commission of said county, on the

Now on this day, the County Commission of the County of Boone does hereby <u>approve</u> the Office of Emergency Management request to pursue securing a Boone County Right of Way Permit to place an outdoor warning siren in the county's right of way adjacent to the address of 6530 E. O'Rear Road, Columbia, Missouri, 65202.

Done this 2nd day of February 2023.

ATTEST:

Brianna L. Lennon

Clerk of the County Commission

Kip Kendrick

Presiding Commissioner

Justin Aldred

District I Commissioner

Janet M. Thompson

District II Commissioner

CERTIFIED COPY OF ORDER

227-2023

STATE OF MISSOURI

ea.

May Session of the April Adjourned

Term. 203

County of Boone

16th

day of

May

20 23

the following, among other proceedings, were had, viz:

In the County Commission of said county, on the

Now on this day, the County Commission of the County of Boone does hereby approve the following Outdoor Warning Siren Agreement Placements.

- 1. City of Ashland-Baldridge Dr.
- 2. New Liberty Primitive Baptist Church
- 3. Pueblo De Dios Church
- 4. The Crossing-EPC Church

Terms of the Agreement are stipulated in the attached Agreement. It is further ordered the Presiding Commissioner is hereby authorized to sign said Agreement.

Done this 16th day of May 2023.

ATTEST:

Brianna L. Lennon

Clerk of the County Commission

Kip Kendrick

Presiding Commissioner

Justin Aldred

District I Commissioner

Janet M. Thompson

District II Commissioner

AN ORDINANCE AUTHORIZING THE CITY ADMINISTRATOR TO ENTER INTO A RIGHT OF USE PERMIT AGREEMENT WITH BOONE COUNTY, MISSOURI ON BEHALF OF ITS OFFICE OF EMERGENCY MANAGEMENT

THEREFORE, BE IT ORDAINED BY THE BOARD OF ALDERMEN OF THE CITY OF ASHLAND, MISSOURI AS FOLLOWS:

Section 1. The Board of Aldermen hereby authorizes the City Administrator, on behalf of the City of Ashland, to enter into a Right of Use Permit Agreement with the Boone County, Missouri on behalf of its Office of Emergency Management. The form and content of the Right of Use Permit Agreement shall be substantially as set forth-in Exhibit "A" which is attached to and made a part of this ordinance.

Section 2. This ordinance shall be in full force and effect from and after its passage and approval.

Dated this 7th day of February, 2023.

Dorise Slinker, Mayor

Attest:

Darla Sapp, City Clerk

Certified as to correct form:

Todd Smith, City Attorney

it will repair or replace the warning sirens with supporting infrastructure at its own cost and hold the City of Ashland harmless for any of the costs associated with the repair or replacement or any other costs associated with the damage to the facilities.

This permit shall remain in effect until canceled by the City of Ashland, which shall be obligated to notify Permittee one (1) year in advance of the cancellation.

IN WITNESS WHEREOF, the said Party of the First Part has caused these presents to be signed by its officers the day and year first written above.

CITY OF ASHLAND, MISSOURI

Kyle Michel

City Administrator

ATTEST:

Darla Sapp

City Clerk

APPROVED TO AS FORM:

Todd Smith

City Attorney

BOONE COUNTY, MISSOURI

(By and through its County Commission):

Зу:____

Kip Kendr)ck

Presiding Commissioner

ATTEST

By: /

Brianna L. Lennon, County Clerk

County Clerk

CERTIFICATION:

Certify that this contract is within the purpose of the appropriation to which it is to be charged and there is an unencumbered balance of such appropriation sufficient

to pay the costs arising from this contract
Kyle Kienan hyw Ce

Auditor

Date

APPROVED AS TO LEGAL FORM

Bv:

Charles J. Dykhouse

County Counselor

RIGHT OF USE PERMIT

The right-of-way of Baldridge Drive located in the right-of-way, within the limits of the City of Ashland, further described by the exhibit(s) attached to this right of use permit.

This permit is subject to the following conditions and stipulations:

- 1. This permit is for the exclusive purpose of construction, improvement, operation, and maintenance of a warning sirens with supporting infrastructure built in the right-of-way of Baldridge Drive.
- 2. This permit does not grant Permittee or any of its officers, agents or employees the right to cut, break, excavate or damage the street pavement of Baldridge Drive without City consent
- 3. Permittee will be responsible for the costs of any future repairs, maintenance or replacements which is the result from Permittee's use under this right-of-use-permit.
- 4. Prior to exercising its right granted herein, Permittee shall present its construction plans or diagrams locating the proposed warning sirens with supporting infrastructure to the City Public Works Department and any other utility existing in the rights-of-way to insure that the proposed plans will not interfere with any existing utility. The Permittee will relocate its improvement if requested to do so by an existing utility.
- 5. Prior to exercising its right granted hereunder, Permittee agrees to obtain all necessary permits required by the City of Ashland pertaining to the work being done in the rights-of-way and to submit a traffic routing plan to be approved by the City Public Works Department.
- 6. If the warning sirens with supporting infrastructure is abandoned, all rights herein granted shall cease and terminate and Permittee shall have no further right of interest therein except that, upon abandonment, Permittee remains responsible for all of Permittee's facilities and structures left in place and any costs to remove them or store them or to otherwise clean up easement.
- 7. If at any time during construction, repair, modification or relocation of warning sirens with supporting infrastructure, or any utility existing in the rights-of-way at the time this permit is granted, is necessary which would require the relocation of the warning sirens with supporting infrastructure, the Permittee shall relocate warning sirens with supporting infrastructure at their own expense.
- 8. The Permittee agrees by exercising its rights under this permit that if the warning sirens with supporting infrastructure is damaged in anyway, whether negligently or intentionally by the construction, repair, modification or relocation of warning sirens with supporting infrastructure or of any utility existing in the rights-of-way of said city street at the time this permit is granted



OUTDOOR WARNING SIREN PLACEMENT AGREEMENT

Boone County, Missouri, on behalf of its Office of Emergency Management (County), and New Liberty Primitive Baptist Church of Boone County, MO. (Church) enter this agreement effective upon execution by both parties of countersigned documents.

The parties agree as follows:

- 1. Use of Site. During the Term hereof, Church shall allow County to install and maintain, at County's expense, a warning siren with supporting infrastructure (the Equipment), in the location described by the red triangle on the attached Exhibit A. County shall at all times have the unrestricted right to enter or leave the warning siren site with full and complete access to its Equipment on a 24-hour per day, seven days per week basis, and will maintain the equipment in good working condition. All County employees working on the site shall be insured at all times.
- **2. Site License Fee.** Church waives any site license fee, as Church's cooperation with County is in furtherance of public safety.
- **3. Term.** The term of this agreement shall be five (5) years, commencing on _____05.16.2023_______, and shall automatically renew from year to year thereafter on the same terms as provided in this agreement, unless earlier terminated by either party by written notice to the other party pursuant to paragraph 4, following.
- 4. Termination and Cancellation.
 - a. Termination for Convenience: The initial term and any renewal terms shall all end on December 31, with the initial five-year term ending on December 31, 2028. This agreement may be terminated by either party giving written termination notice to the other party at least one hundred twenty (120) days before the end of any such term.
 - **b. Termination for Funding:** This license may be terminated at any time if County does not appropriate sufficient funding for the purposes of this Agreement during County's annual budget process.
- **5. Removal of Equipment.** Unless otherwise mutually agreed by the parties, County shall remove all of the Equipment prior to the end of the Term and shall leave the sites in substantially the same condition that existed as of the date of this Agreement, except for ordinary wear and tear and occurrences for which County is not responsible hereunder.
- **6. Assignment.** This Agreement shall inure to the benefit of and be binding upon the Parties and their respective successors and permitted assigns. Neither Party shall assign this Agreement or any of its rights or obligations hereunder without the prior written consent of the other Party.
- **7. Electrical Service.** County agrees to furnish and pay for the electric service to operate all the equipment, such cost and expense to be considered part of the waived License Fee.

- **8. Notices.** Any notice or demand required or permitted to be given or made hereunder shall be deemed given when received. Notices may be sent by messenger delivery, overnight delivery, or certified mail (return-receipt requested) in a sealed envelope, postage prepaid, and addressed as follows:
 - a. If to the Church:

Church Pastor,

4200 E. Liberty Lane Hartsburg, Missouri 65039.

b. If to the County:

Emergency Management Director,

May 20, 23.

2145 E. County Dr. Columbia, Missouri 65202.

- **9. Waiver.** Failure or delay on the part of either party to exercise any right, power, or privilege hereunder shall not operate as a waiver thereof.
- **10. Prior Negotiations.** This License constitutes the entire agreement of the parties hereto with respect to the subject matter hereof and shall supersede all prior offers, negotiations, and agreements.
- **11. Amendment.** No amendment of this Agreement shall be valid unless made in writing and signed by duly authorized officers or representatives of County and Church.
- **12. Governing Law.** This Agreement shall be construed and governed in accordance with the laws of the State of Missouri.

SO AGREED:

IN WITNESS WHEREOF, the parties have executed this license as of the day of

[Signatures appear on the next page.]

New Liberty Primitive Baptist Church of Boone County, I	Vissouri	
BY:		
John T	Anderson Pa	ston
Title -	=	
Attest:		
Z Z Lucas Karr	Board	of Directors
Title –		
Boone County, Missouri		
(By and through its County Commission):		
(0)		
BY:		
and the second s		
toth		
Kip Kendrick, Presiding Commissioner		
ATTEST:		
ATTEST.		
A Language Commence		
Brianna L. Lennon, County Clerk		
Approved as to legal form:		
010		
CX Leein		
Charles J. Dykhouse, County Counselor		

CERTIFICATION:

CERTIFICATION:
I certify that this contract is within the purpose of the appropriation to which it is to be charged and there is an unencumbered balance of such appropriation sufficient to pay the costs arising from this contract.

Auditor

Date





OUTDOOR WARNING SIREN PLACEMENT AGREEMENT

Boone County, Missouri, on behalf of its Office of Emergency Management (County), and Pueblo De Dios Church of Boone County, MO. (Church) enter this agreement effective upon execution by both parties of countersigned documents.

The parties agree as follows:

- 1. Use of Site. During the Term hereof, Church shall allow County to install and maintain, at County's expense, a warning siren with supporting infrastructure (the Equipment), in the location described by the red triangle on the attached Exhibit A. County shall at all times have the unrestricted right to enter or leave the warning siren site with full and complete access to its Equipment on a 24-hour per day, seven days per week basis, and will maintain the equipment in good working condition. All County employees working on the site shall be insured at all times.
- **2. Site License Fee.** Church waives any site license fee, as Church's cooperation with County is in furtherance of public safety.
- 4. Termination and Cancellation.
 - a. Termination for Convenience: The initial term and any renewal terms shall all end on December 31, with the initial five-year term ending on December 31, 2028. This agreement may be terminated by either party giving written termination notice to the other party at least one hundred twenty (120) days before the end of any such term.
 - **b. Termination for Funding:** This license may be terminated at any time if County does not appropriate sufficient funding for the purposes of this Agreement during County's annual budget process.
- **5. Removal of Equipment.** Unless otherwise mutually agreed by the parties, County shall remove all of the Equipment prior to the end of the Term and shall leave the sites in substantially the same condition that existed as of the date of this Agreement, except for ordinary wear and tear and occurrences for which County is not responsible hereunder.
- **6. Assignment.** This Agreement shall inure to the benefit of and be binding upon the Parties and their respective successors and permitted assigns. Neither Party shall assign this Agreement or any of its rights or obligations hereunder without the prior written consent of the other Party.
- **7. Electrical Service.** County agrees to furnish and pay for the electric service to operate all the equipment, such cost and expense to be considered part of the waived License Fee.

- **8. Notices.** Any notice or demand required or permitted to be given or made hereunder shall be deemed given when received. Notices may be sent by messenger delivery, overnight delivery, or certified mail (return-receipt requested) in a sealed envelope, postage prepaid, and addressed as follows:
 - a. If to the Church:Church Reverend,6401 S. Sinclair Rd. Columbia, Missouri 65203.
 - b. If to the County:Emergency Management Director,2145 E. County Dr. Columbia, Missouri 65202.
- **9. Waiver.** Failure or delay on the part of either party to exercise any right, power, or privilege hereunder shall not operate as a waiver thereof.
- **10. Prior Negotiations.** This License constitutes the entire agreement of the parties hereto with respect to the subject matter hereof and shall supersede all prior offers, negotiations, and agreements.
- **11. Amendment.** No amendment of this Agreement shall be valid unless made in writing and signed by duly authorized officers or representatives of County and Church.
- **12. Governing Law.** This Agreement shall be construed and governed in accordance with the laws of the State of Missouri.

SO AGREED:

May , 20 23

IN WITNESS WHEREOF, the parties have executed this license as of the 4day of

[Signatures appear on the next page.]


Pueblo De Dios Church of Boone County, Missouri BY:
Title - Pastor
Attest: Evin Munillo Agaitor Lider Chu-ch
Title-
nue –
Boone County, Missouri (By and through its County Commission):
(by and through its county commission).
BY:
Kip Kendrick, Pesiding Commissioner
ATTEST:
- Brianna L Lennonsi
Brianna L. Lennon, County Clerk
Approved as to legal form:
Of Kolliers
Charles J. Dykhouse, County Counselor

CERTIFICATION:
I certify that this contract is within the purpose of the appropriation to which it is to be charted and there is an unencumbered balance of such appropriation sufficient to pay the costs arising from this contract.

Auditor

Date

New Siren Site



OUTDOOR WARNING SIREN PLACEMENT AGREEMENT

Boone County, Missouri, on behalf of its Office of Emergency Management (County), and The Crossing-EPC of Columbia of Boone County, MO. (Church) enter this agreement effective upon execution by both parties of countersigned documents.

The parties agree as follows:

- 1. Use of Site. During the Term hereof, Church shall allow County to install and maintain, at County's expense, a warning siren with supporting infrastructure (the Equipment), in the location described by the red triangle on the attached Exhibit A. County shall at all times have the unrestricted right to enter or leave the warning siren site with full and complete access to its Equipment on a 24-hour per day, seven days per week basis, and will maintain the equipment in good working condition. All County employees working on the site shall be insured at all times.
- **2. Site License Fee.** Church waives any site license fee, as Church's cooperation with County is in furtherance of public safety.

3.	Term. The term of this agreement shall be five (5) years, commencing on
	05.16.2023, and shall automatically renew from year to year thereafter
	on the same terms as provided in this agreement, unless earlier terminated by either party by
	written notice to the other party pursuant to paragraph 4, following.

- 4. Termination and Cancellation.
 - a. Termination for Convenience: The initial term and any renewal terms shall all end on December 31, with the initial five-year term ending on December 31, 2028. This agreement may be terminated by either party giving written termination notice to the other party at least one hundred twenty (120) days before the end of any such term.
 - **b. Termination for Funding:** This license may be terminated at any time if County does not appropriate sufficient funding for the purposes of this Agreement during County's annual budget process.
- **5. Removal of Equipment.** Unless otherwise mutually agreed by the parties, County shall remove all of the Equipment prior to the end of the Term and shall leave the sites in substantially the same condition that existed as of the date of this Agreement, except for ordinary wear and tear and occurrences for which County is not responsible hereunder.
- **6. Assignment.** This Agreement shall inure to the benefit of and be binding upon the Parties and their respective successors and permitted assigns. Neither Party shall assign this Agreement or any of its rights or obligations hereunder without the prior written consent of the other Party.
- **7. Electrical Service.** County agrees to furnish and pay for the electric service to operate all the equipment, such cost and expense to be considered part of the waived License Fee.

- **8. Notices.** Any notice or demand required or permitted to be given or made hereunder shall be deemed given when received. Notices may be sent by messenger delivery, overnight delivery, or certified mail (return-receipt requested) in a sealed envelope, postage prepaid, and addressed as follows:
 - a. If to the Church:

Assistant Director of Operations, 3615 Southland Drive Columbia, Missouri 65201.

b. If to the County:

Emergency Management Director,

May 20 33.

2145 E. County Dr. Columbia, Missouri 65202.

- **9. Waiver.** Failure or delay on the part of either party to exercise any right, power, or privilege hereunder shall not operate as a waiver thereof.
- **10. Prior Negotiations.** This License constitutes the entire agreement of the parties hereto with respect to the subject matter hereof and shall supersede all prior offers, negotiations, and agreements.
- **11. Amendment.** No amendment of this Agreement shall be valid unless made in writing and signed by duly authorized officers or representatives of County and Church.
- **12. Governing Law.** This Agreement shall be construed and governed in accordance with the laws of the State of Missouri.

SO AGREED:


IN WITNESS WHEREOF, the parties have executed this license as of the day of

[Signatures appear on the next page.]

The Crossing Church of Boone County, Missouri
BY: CHRIS WALTERS
CAN
Title - ASSISTANT DIRECTOR OF OPERATIONS
Attest: Steve L. Hulson 12 Medse
Title - IT Manager
Boone County, Missouri
(By and through its County Commission):
BY:
Kol
Kip Kendılink, Presiding Commissioner
ATTEST:
$p \cdot \neg (0, 0)$
Manna & Gennony
Brianna L. Lennon, County Clerk
Approved as to legal form:
A Mouse
Charles J. Dylhouse, County Counselor

CERTIFICATION:

I certify that this contract is within the purpose of the appropriation to which it is to be charged and there is an unencumbered balance of such appropriation sufficient to pay the costs arising from this contract.



New Siren Site - Crossings Church

