CERTIFIED COPY OF ORDER

STATE OF MISSOURI

May Session of the April Adjourned

10 Term. 20

County of Boone

In the County Commission of said county, on the

13th

day of May

10 20

the following, among other proceedings, were had, viz:

Now on this day the County Commission of the County of Boone does hereby approve the following budget revision to cover the cost of a new monitor and display adapter for the Collector's Office:

Department	Account	Department Name	Account Name	Decrease \$	Increase \$
1150	91301	Collector	Computer Hardware		199.00
1150	23850	Collector	Minor Equipment	199.00	

Done this 13th day of May, 2010.

ATTEST:

Wendy S. Noren

Clerk of the County Commission

Kenneth M. Pearson

Presiding Commissioner

Miller

Karen M. Miller

District I Commissioner

District II Commissioner

REQUEST FOR BUDGET REVISITION Order # 242-2010

BOONE COUNTY, MISSOURI lease do not remove staple.

5-11-10 EFFECTIVE DATE

FOR AUDITORS USE

DISTRICT II COMMISSIONER

Revised 04/02

											(Use whole	\$ amounts)
											Transfer From	Transfer To
De	pa	rtme	ent		Ac	COL	unt		Department Name	Account Name	Decrease	Increase
1	1	5	0	9	1	3	0	1	Collector	Computer Hardware		199.00
1	1	5	0	2	3	8	5	0	Collector	Minor Equip	199.00	
										<u> </u>		

Describe the circumstances requiring this Budget Revision. Please address any budgetary impact for the remainder of this year and subsequent years. (Use an attachment if necessary): To cover cost of new monitor and display adapter for collector's office, Pat Lensmeyer. Funds were not previously budgeted in class 9 accounts.

Do you anticipate that this Budget Revision will provide sufficient funds to complete If not, please explain (use an attachment if necessary):	e the year? ⊠YES ☐NO
Requesting Official	
TO BE COMPLETED BY AUDITOR'S OFFICE	
A schedule of previously processed Budget Revisions/Amendments is attached	ed.
Unencumbered funds are available for this budget revision.	
Comments:	Agenda
cx 2	0
U Auditor's Office V	
	\bigcirc



May 10, 2010 11:38 AM

State of MO-PVC-ST -- C206026001

Page 1 of 1

1207362.1 Quote Number:

repared By

Vorld Wide Technology, Inc. i6 Weldon Parkway St. Louis, MO 63043

'hone: ax:

:-mail: 3.D.C.:

Account Manager: Acct. Mgr. Phone: Acct. Mgr. e-mail:

Frost, Majesty M.

314-569-7023

800-775-5475

majesty.frost@wwt.com

FROST, MAJESTY M.

Submitted Date:

Contact: Agency/Company:

Irish, Ryan

Boone County, MO - Information Technology

0% Contract Fee (Minimum \$0.00):

Shipping Charges:

Grand Total:

\$0.00

\$0,00

\$141.00

Phone: Fax: e-mail:

573-886-4445

rirish@boonecountymo.org

Bid #: WWT Quote #: HP Compaq LE1911

1207362.1

Ite	n Description		Manufacturer		Part Number	al de la companya de	Qty	Customer Unit Price	Extended *ATS Price (Days)
1	HP Compaq LE1911 - LCD display - TFT - 19" - 1280 x 102 mm VGA - black, silver	4 / 60 Hz - 250 cd/m2 - 1000:1 - 5 ms - 0.294	HEWLETT PACKARD	W.	EM887AA#AB'A	* * ⁻	1	\$141.00	\$141.00
-					Subtotal:		_		\$141.00

-To learn more about WWT's Cisco Authorized Training Courses, Rates Promotions, -go online to http://www.wwt.com/ciscotraining.html or call WWT today at (800) 432-7008 Please call 888-234-8898

Option #1 - Sales/Place Order Option #2 - Order Status/Return

Option #3 - Service (report a trouble call Option #4 - Hardware Maintenance Pricing

^{*} ATS - Available to Ship

MonoPrice Best Quality Products at the Lowest P		la temperatura (n. 1800). Persida de la composició de la		ool & Government's P.O. Fax them through an ISO1400	
HOME HOME THEATER CA	Login Order Tra			Cart Wish List Viev	ved Items
℃ search	Go Product Catalog		Supp	ort Company Privacy	/ Help & Info
Your Shopping Cart	Your Wish List	PID	QTY 1	100	AcAfee SECURE
Update Remove selected I	tems Sav	e to Select Wish List	Sav	e selected Items	
PID Qty. Pro	duct Name			Price	Line Total
5324 1 USE	3 2.0 Display Adapter DVI/VGA/HDMI (16	500x1200)		\$50.67	\$50.67
Total Weight : 2 LBs.					
Shipping From Rancho Cucamo	onga, CA 91730, USA			SubTotal	\$50.67
United States 🕮 Canada	(+) Other Countries			S&H Cost	\$6.35
Shipping ZipCode 65201 Get 5&H Rate Cart #: 9875051174215	Please choose a Shipping Method IISES Profits: 223 Distress days \$6 Third Day: 3 business days \$10.08] Second Day: 2 business days \$11.8 Next Day: 1 business day \$22.35] * Because the total weight of the iter	5 5]	s than 2 Ol Ps		
	[Standard: 3-5 business days] is not	available.			
Shipping To USA including HI, A	KK, PR, VI, APO, FPO, other US Territorie	s, Canada and Other Countri	es. 📴 🕍	Grand Total	\$57.02
				₹ Scroll Down to Check o	

ATTENTION - Shipping Information

Please note that USPS Priority shipping is NOT a delivery time guaranteed service. If your order is time-sensitive or need to have the order by a certain date, please choose 3rd Day, 2nd Day, or Next Day shipping method instead. Based on our experience, 90% of USPS Priority shipments have been delivered within 1-3 business days.

Scheduled Shipping Cut-Off Time (Current Local Time: 5/11/2010 7:42:21 AM PT)

Shipping Method	Delivery Transit-Time Guaranteed?	Cut-Off Time	Estimated Ship Date
USPS First Class: 3-4 business days	NO	6AM PT	5/12/2010
USPS Priority: 2-3 business days	NO	6AM PT	5/12/2010
Standard: 3-5 business days (UPS Ground)	NO	6AM PT	5/12/2010
Third Day: 3 business days (UPS 3 Day Select)	YES	6AM PT	5/12/2010
Second Day: 2 business days (UPS 2nd Day Air)	YES	6AM PT	5/12/2010
Next Day: 1 business day (UPS Next Day Air)	YES	6AM PT	5/12/2010
OnTrac Overnight for CA, NV, AZ: 1 business day (Monday-Friday)	NO	6AM PT	5/12/2010
Overnite Express: 1 business day	NO	6AM PT	5/12/2010

Please note the transit time is calculated after the order has been shipped in business days which excludes weekends and holidays. The shipping day/processing day does not count toward the transit period. Thanks for shopping with us.

Continue Shopping



My Account	Customer Service	Shopping Info.	Company Info.	Payment Methods
My Account Order Status Track My Order	 Contact Us RMA Request New Account Registration Technical Support 	SupportPrivacy PolicyProduct CatalogPurchase Order	 Company Information 	 Credit Card PayPal Google Checkout Check / Money Order

From:

Aron Gish

To:

Brian McCollum; Patricia Lensmeyer

Date:

5/11/2010 9:44 AM Re: Additional monitor

Subject: Attachments:

1207362.1_1.pdf; USB_DisplayAdt.pdf

CC:

Trudy Fisher

Brian,

Attached you will find the monitor quote (\$141.00) and a quote for a USB Display Adaptor (\$57.02). Thanks.

Aron

>>>

From: Brian McCollum

To:Aron Gish; Patricia Lensmeyer **Date:** 5/6/2010 9:18 AM **Subject:** Re: Additional monitor

Aron,

We will purchase the monitor using account 1150-91301, via a budget revision from 1150-23850. Email we the quote when you

have it and I'll start on the paperwork for the revision.

Thanks, Brian

>>> Patricia Lensmeyer 5/6/2010 9:12 AM >>>

Thanks, Aron.

Brian, please send Aron the funding information as we discussed.

Pat

>>> Aron Gish 5/6/2010 9:04 AM >>>

Yes. Will you be using your funding to do this purchase? I will need that information for the memo to Commission to purchase a new asset.

Thanks,

Aron

Aron Gish
Director of Information Technology
Roger B. Wilson Boone County Government Center
Dept. of Information Technology
801 E Walnut, Room 228
agish@boonecountymo.org
Columbia, MO 65201-4890
1.573.886.4319

>>> Patricia Lensmeyer 05/06/10 8:35 AM >>>

Thanks, Aron. I would like to move forward on this. My current monitor is 19". Is that size available in this price range. Pat

>>> Aron Gish 5/6/2010 8:14 AM >>>

Pat,

This would be around \$200. The monitors haven costing from 135.00 - 155.00 and the adaptor to add the additional monitor to a pc is about \$60. Let me know if you want to move forward with this and I can start the process.

Thanks,

Aron

>>>

From: Patricia Lensmeyer

To:Aron Gish

FY 2010
Budget Amendments/Revisions
Collector (1150)

Index #	Date Recd	Dept	Account	Dept Name	Account Name	\$Increase	\$Decrease	Reason/Justification	Comments
1	2/17/2010	1150 1150 1150	91302 92000 60050	Collector Collector Collector	Computer Software Replcement Office Equipment Equip Serv Contract	805	490 315	Cover increase cost of copier - added an additional large capacity paper tray.	
2	5/11/2010	1150 1150	91301 23850	Collector Collector	Computer Hardware Minor Equip	199	199	Cover cost of additional monitor and display adapter for Collector.	



BOONE COUNTY

Department of Information Technology

ROGER B. WILSON BOONE COUNTY GOVERNMENT CENTER 801 E. Walnut, Room 221 Columbia, MO 65201-4890 573-886-4315

Aron Gish

Director

DATE:

May 13th, 2010

TO:

Ken Pearson, Presiding Commissioner Karen Miller, District I Commissioner Skip Elkin, District II Commissioner

FROM:

Aron Gish

SUBJECT:

Fixed Asset Purchase Request - Collector

cc:

June Pitchford, County Auditor Caryn Ginter, Budget Analyst Pat Lensmeyer, County Collector

Pat Lensmeyer, in the Collector's Office, has requested a second monitor. The request from Pat states a second monitor would allow her to access AS400 info while utilizing GroupWise and Microsoft Office applications. In most cases a second monitor greatly reduces the number of printouts created for referencing information while doing data entry or data validation.

The purpose of this request is to seek approval to add a new monitor that will be purchased from class 9. Brian McCollum has prepared a budget revision for this fixed asset request. The budget revision will move funding to account 1150-91301 (Computer Hardware) from 1150-23850 (Minor Equip and Tools) which will cover this purchase.

The total amount of the purchase will be \$141.00 for the monitor and \$57.02 for a display adapter.

Total Purchase (hardware and software): \$198.02

Total On-going Yearly Maintenance: \$ NO CHARGE

Thank you for your consideration.

CERTIFIED COPY OF ORDER

STATE OF MISSOURI

May Session of the April Adjourned

Term. 20

10

County of Boone

In the County Commission of said county, on the

 13^{th}

day of May

10 20

the following, among other proceedings, were had, viz:

Now on this day the County Commission of the County of Boone does hereby approve Amendment #1 to 02-22Jan09 with America's Parking Remarking, Inc. It is further ordered the Acting Presiding Commissioner is hereby authorized to sign said contract.

Done this 13th day of May, 2010.

ATTEST:

Clerk of the County Commission

Presiding Commissioner

Karen M. Miller

District I Commissioner

Skip Elkin

District II Commissioner

MEMORANDUM

Boone County Commission

FROM: Melinda Bobbitt, CPPB

DATE: May 4, 2010

Amendment Number One - 02-22JAN09 - Pavement Marking (Striping)

Contract 02-22JAN09 - Pavement Marking was approved in commission on February 16, be paid from department 2040 - PW - Maintenance Operations, account 71100 - Outside2009. The attached amendment adds curb and handwork for 2010 for \$1,642.00 and will Services. \$201, \$29.00 remains in the account at this time.

cc: Bid File

Comm Order # _____

Leturn to Auditor's Office lease do not remove staple.

pope

5/4/10

PURCHASE REQUISITION BOONE COUNTY, MISSOURI

REQUEST BC	OONE COUNTY, MISSOU	RI
12311 America's Parking Remarking	Inc.	
VENDOR VENDOR NAME NO.		PHONE #
ADDRESS	CITY	STATE ZIP
•	BID DOCUMENTATION and to demonstrate compliance with statutory bidd 560, 50.753-50.790, and the Purchasing Manual—S	<u> </u>
■ Bid /RFP (enter # below) ■ Sole Source (enter # below) ■ Emergency Procurement (enter # below) ■ Written Quotes (3) Attached (>\$750 to \$4,499) ■ Purchase is <\$750 and is NOT covered by an existing bid or sole source	Not Subject To Bidding (select ap Utility Employee Travel/Meal Reimb Training (registration/conf fees) Dues Pub/Subscription/Transcript Copies Refund of Fees Previously Paid to County	ppropriate response below): Mandatory Payment to Other Govt Court Case Travel/Meal Reimb Tool and Uniform Reimb Inmate Housing Remit Payroll Withheld Agency Fund Dist (dept #s 7XXX)
#02-22JAN09 (Enter Applicable Bid / Sole Source / Emergency Number)	Professional Services (see Purchasing Policy Intergovernmental Agreement Not Susceptible to Bidding for Other Reasons	Section 3-103); enter RFP if applicable

Ship to Department

Bill to Department # 2040

D	epar	rtme	nt			Ac	ccou	unt		Item Description	Qty	Unit Price	Amount
2	0	4	0		7	1	1	0	0	Curb and handwork as detailed on quote 60839	1	1642.00	1642.00
			· ·		 				-				
				 				 	_				
) }			} 						
										TOTAL			1642.00

I certify that the goods, services or charges specified above are necessary for the use of this department, are solely for the benefit of the county, and have been procured in accordance with statutory bidding requirements.

Melinda Bobbitt		•
Prepared By	Co 5/ulio	
Requesting Official	Auditor Approval	Revised 07/05

Commission Order: 243-26 10

CONTRACT AMENDMENT NUMBER ONE PURCHASE AGREEMENT FOR PAVEMENT MARKING (STRIPING)

The Agreement **02-22JAN09** dated February 16, 2009 made by and between Boone County, Missouri and America's Parking Remarking, Inc. for and in consideration of the performance of the respective obligations of the parties set forth herein, is amended as follows:

- 1. Add to contract the attached handwork and curb work detailed in attached quote number 60839.
- 2. Except as specifically amended hereunder, all other terms, conditions and provisions of the original agreement shall remain in full force and effect.

IN WITNESS WHEREOF the parties through their duly authorized representatives have executed this agreement on the day and year first above written.

BOONE COUNTY, MISSOURI
by: Boone County Commission
Kenneth M. Pearson, Presiding Commissioner
ATTEST: Miller Acting
Wendy S. Norgh, County Clerk

AUDITOR CERTIFICATION

In accordance with RSMo 50.660, I hereby certify that a sufficient unencumbered appropriation balance exists and is available to satisfy the obligation(s) arising from this contract. (Note: Certification of this contract is not required if the terms of this contract do not create a measurable county obligation at this time.)

Jane E. Potchford	5/11/10	2040/71100 - Term and Supply
Signature by	Date	Appropriation Account

02-22JAN09 5/4/2010

AMERICA'S PARKING REMARKING

5640-B Telegraph Rd. #220 St. Louis, MO. 63129 PH (314) 591-5643 FAX (314) 846-8133

Estimate

Date	Estimate #
4/22/2010	60839

Name / Address

BOONE COUNTY PUBLIC WORKS

ATTN: John Watkins 5551 South Highway 63 Columbia, MO 65201-9711

			Project
Description	Qty	Cost	Total
Quote for additional curbs and handwork not included in contract Picture #1921 - Paint yellow curb around island Picture #1924 - Paint white edging around island - 12" in from edge Picture #1925 - Paint white hashes Picture #1926 - Paint yellow curb around island Picture #1927 - Paint yellow curb around island		0.00 260.00 395.00 320.00 392.00 275.00	0.00 260.00 395.00 320.00 392.00 275.00
If you have any questions, please contact Vicky Groth at (314) 591-5	643. Thank you.	Total	\$1 ,642.00

CERTIFIED COPY OF ORDER

244-2010

STATE OF MISSOURI
County of Boone

May Session of the April Adjourned

Term. 20 10

In the County Commission of said county, on the

13th

day of May

20 10

the following, among other proceedings, were had, viz:

Now on this day the County Commission of the County of Boone does hereby award bid 19-15Apr10– Peabody Asphalt Overlay to APAC Missouri. It is further ordered the Acting Presiding Commissioner is hereby authorized to sign said contract.

Done this 13th day of May, 2010.

ATTEST:

Wendy S. Noren

Clerk of the County Commission

<u>Absent</u>

Kenneth M. Pearson

Presiding Commissioner

heller)

Karen M. Miller

District I Commissioner

Skip Elkin

District II Commissioner

Boone County Purchasing

Tyson Boldan Buyer



601 E. Walnut, Room 208 Columbia, MO 65201 Phone: (573) 886-4392

Fax: (573) 886-4390

MEMORANDUM

TO:

Boone County Commission

FROM:

Tyson Boldan

DATE:

May 12, 2010

RE:

19-15APR10 – Peabody Road Asphalt Overlay, 2010 Pavement

Preservation

The Bid for Peabody Road Asphalt Overlay, 2010 Pavement Preservation closed on April 22, 2010. Three bids were received. Purchasing and the Public Works department recommend award to APAC Missouri for offering the lowest and best bid for Boone County.

The Bid Amount for this project was \$143,331.75. The R.A.P. (Recycled Asphalt Product) deduction from the Bid Amount is equal to \$2.00 per ton multiplied by 1575 estimated tons, for a total deduction of \$3,150.00. The R.A.P. deduction brings the Bid Amount to \$140,181.75. After including a 10% contingency amount of \$14,018.18 this project has a Purchase Order total of \$154,199.93. Invoices from this contract will be paid from department 2041 – PW – Pavement Preservation, account 71100 – Outside Services. The engineer's estimated amount was \$157,630.00.

Attached is the Bid Tabulation for your review.

ATT: Bid Tabulation

cc:

Dan Haid

Bid File

19-15APR10 - Peabody Road Asphalt Overlay

BID TABL	JLATI	ON	ENGINE	ER'S ESTIMATE		APAC	CHRI	STENSEN	F	RECH	A	verage
					Unit							<u> </u>
Description	Unit	Qty.	Unit Price	Total	Price	Total	Unit Price	Total	Unit Price	Total	Unit Price	Total
Mobilization	LS	1	\$3,000.00	\$3,000.00	\$1,460.00	\$1,460.00		\$1,500.00		\$700.00	#REF!	#REF!
Removals – (Includes			}		\$2,370.00		\$500.00		\$760.00		l	
Millings)	LS	1	\$2,000.00	\$2,000.00		\$2,370.00		<u>\$5</u> 00.00		<u>\$76</u> 0.00	#REF!	#REF!
Traffic Control	LS	1	\$2,000.00	\$2,000.00	\$740.00	\$740.00		\$500.00		\$4,200.00	#REF!	#REF!
Type 1 Rolled Stone -					\$65.00		\$30.00		\$33.34		<u>'</u>	
(Driveway Transitions)	TON	15	\$35.00	\$525.00		\$975.00		\$450.00		\$500.10		#REF!
Ditching	LF	40	\$10.00	\$400.00	\$19.25	\$770.00				\$750.00	#REF!	#REF!
Type 1 Rock Blanket					\$51.00	04.000.00	\$50.00		\$80.00	#4 000 00		(ID##)
w/ Fabric Liner	SY	20	\$30.00		650.00	\$1,020.00		\$1,000.00		\$1,600.00		#REF!
Dig Out Repair	SY	80	\$65.00	\$5,200.00	\$59.20	\$4,736.00		T. E 0 0 1 0 0		\$6,900.00	#REF!	#REF!
Dig Out Repair – Extra Depth	CY	10	\$80.00	\$800.00	\$300.00	\$3,000.00	\$40.00	_ \$400.00	\$85.00	\$850.00	#REF!	#REF!
24" CMP - Aluminized	LF	60	\$50.00	\$3,000.00	\$105.35	\$6,321.00	\$105.00		980 00	\$4,800.00	#REF!	#REF!
Asphalt Driveway					\$89.00		\$70.00		\$105.56			
Approach - Full Depth	SY	9	\$70.00	\$630.00		\$801.00		\$630.00		\$950.04	#REF!	#REF!
Asphalt BP-2, Wedge/Leveling					\$70.90		\$68.00		\$82.00	e .		
Course	TON	250	\$90.00	\$22,500.00		\$17,725.00		\$17,000.00		\$20,500.00	#REF!	#REF!
Asphalt BP-2 Surface]		\$65.15		\$68.00	l	\$79.00			ļ
Course	TON	1325	\$75.00	\$99,375.00		<u>\$86,32</u> 3.75		\$90,100.00		\$104,675.0 0	#REF!	#REF!
Asphalt Driveway Repair	SY	20	\$80.00	\$1,600.00	\$74.20	\$1,484.00		\$1,400.00		\$1,525.00	#REF!	#REF!
Subsurface Drain	EA	2	\$3,000.00	\$6,000.00	\$2,698.00	\$5,396.00	\$2,600.00	\$5,200.00	\$2,500.00	\$5,000.00	#REF!	#REF!
			1		\$2,700.00		\$5,000.00		\$3,250.00			
Seeding & Type 3 Mulching (Hydro-Seed)	LS	1	\$3,000.00	\$3,000.00		\$2,700.00	Į	\$5,000.00		\$3,250.00	#REF!	#REF!
Erosion Control	LS	1	\$2,000.00	\$3,000.00	\$390.00	\$2,700.00 \$390.00						#REF!
1' Wide Top Soil Edge		 -	\$2,000.00	ψ2,000.00	\$7,120.00	Ψ030.00	\$5,000.00	<u>Ψ000.00</u>	\$5,000.00	Ψ, σσ.σσ	#ICE!	#1121:
Treatment	LS	1	\$5,000.00	\$5,000.00	\$.1.25.00	\$7,120.00		\$5,000.00	1 ' ' '	\$5,000.00	#REF!	#REF!
Bid Total		STATES	1 1 1 1 1 1 1 1 1 1 1 1 1 1 1 1 1 1 1	\$157,630.00		\$143,331.75		\$143,080.00		\$162,710.14		#REF!
R.A.P.Deduction Per To	on	<u> </u>	1 1 1 1 1 1 1 1 1 1 1 1 1 1 1 1 1 1 1	1.000 1.000		\$2.00	G-98-40-48-4-1-1-1-1-1-1-1-1-1-1-1-1-1-1-1-1-1-	\$1.00	 	\$2.00	 	PRODUCE ACCESS TO THE CONTRACT OF
Notice to Bidders						YES		YE\$		YES]	
Bid Response			<u> </u>			YES		YES		YES]	
Statement of Bidder's C	<i>Qualification</i>	s	 	ļ		YES	ļ	YES	 	YES	4	
Instruction to Bidders Bid Form			 	 		YES YES	 	YES YES	 	YES YES	-	
Anti-Collusion Statemer	nt		 	 		YES YES		YES YES		YES	1	
Signature and Identity of			†			YES	 	YES		YES	†	
Bidder's Acknowledgme						YES		YES		YES]	

 1575
 \$3,150.00
 \$140,181.75
 \$1,575.00
 \$141,505.00
 \$3,150.00
 \$159,560.14

04/27/10 REQUEST		```			
		.0	mm Order #	<u> </u>	
			urn to Auditor's Office ase do not remove st		pulc
		PURCHASE REC	OUISITION		
			·		
DATE		BOONE COUNTY	, MISSOURI		
	AC Missouri C	enstruction	-	573-814-330	08
NO	NDOR NAME D. Box 159	Colum	h.i.	PHONE # MO 6	SONE
	DRESS	CITY	Dia	STATE ZI	5205 P
				<u> </u>	
	This field MUS	BID DOCUMENTATI be completed to demonstrate compliance		uirements.	
		to RSMo 50.660, 50.753-50.790, and the Pu			
Bid /RFP (enter #		Not Subject ⁻ ☐ Utility	To Bidding (select appropria	ite response belo Mandatory Paymo	
Emergency Procu	rement (enter#b	elow)	Reimb 🔲 (Court Case Trave	I/Meal Reimb
Written Quotes (3 Purchase is <\$75	and is NOT cove	ed by an Dues		Tool and Uniform Inmate Housing	
existing bid or sole	source	Pub/Subscription/Transc		Remit Payroll With Agency Fund Dist	
†19-15APR10		☐ Internovernmental Agree	ee Purchasing Policy Section	3-103); enter RFI	if applicable
Enter Applicable Bid / S	ole Source / Emerge		ng for Other Reasons (Explain	n):	
Ship to Departme	nt # 2045	Bill to	Department # 2045		
Department	Account	Item Description	n Qty	Unit Price	Amount
2 0 4 / 7	1 1 0 0	Peabody Asphalt Overlay	1	140181.75	140,181.75
2 0 4 1	1 1 0 0	T .	ingency 1	14018.18	14,018.18
				-	
					
				 	
	 			 -	
+-+	┼╃╂╄			 	
	1 1 1 1	<u></u>			1
			l l		···

o: County Clerk's Office

War wor word go, ou trans or our or our

244-2010

CONTRACT AGREEMENT

THIS AGREEMENT, made and entered into by and between the County of Boone through the <u>Boone County Commission</u> (hereinafter referred to as the Owner), and **APAC Missouri**, (hereinafter referred to as the Contractor).

WITNESSETH: That for and in consideration of the acceptance of Contractor's bid and the award of this contract to said Contractor by the Owner and in further consideration of the agreements of the parties herein contained, to be well and truly observed and faithfully kept by them, and each of them, it is agreed between the parties as follows, to wit:

The Contractor at his own Expense hereby agrees to do or furnish all labor, materials, and equipment called for in the bid designated and marked:

BID NUMBER 19-15APR10 - Peabody Road Asphalt Overlay, 2010 Pavement Preservation Project No. 10-642 BOONE COUNTY, MISSOURI

and agrees to perform all the work required by the contract as shown on the plans and specifications. The contract award includes the deduction of Recycle Asphalt Products in the amount of \$3,150.00 coming to a Bid Total in the amount of \$140,181.75.

The following contract documents and any applicable Addenda are made a part hereof as fully as if set out herein: Change orders issued subsequent to this contract shall be subject to the terms and conditions of the agreement unless otherwise specified in writing.

Notice to Bidders

Bid Response

Work Authorization Certification

Statement of Bidders Qualifications

Instructions to Bidders

Bid Forms

Anti-Collusion Statement

Signature and Identity of Bidder

Bidders Acknowledgment

Insurance Requirements

Contract Conditions

Contract Agreement

Performance Bond

Labor & Material Payment Bond, which shall be completed and returned to the

County within 15 days of the date of this Contract

General Specifications

Technical Specifications

Special Provisions / Project Notes

Asphalt Pricing Index

Affidavit—OSHA Requirements

Affidavit---Prevailing Wage

State Wage Rates-Annual Wage Order No. 16

Boone County Standard Terms and Conditions

Plan Sheets Details

It is understood and agreed that, except as may be otherwise provided for by the "General Specifications, and "Technical Specifications," and "Special Provisions" the work shall be done in accordance with the "Missouri Standard Specifications for Highway Construction, 1999", a copy of which can be obtained from the State of Missouri, Missouri Highway and Transportation Division in Jefferson City, Missouri. Said Specifications are part and parcel of this contract, and are incorporated in this contract as fully and effectively as if set forth in detail herein.

The Contractor further agrees that he is fully informed regarding all of the conditions affecting the work to be done, and labor and materials to be furnished for the completion of this contract, and that his information was secured by personal investigation and research and not from any estimates of the Owner; and that he will make no claim against the Owner by reason of estimates, tests, or representation of any officer, agent, or employees of the Owner.

The said Contractor agrees further to begin work not later than the authorized date in the Notice to Proceed, and to complete the work within the time specified in the contract documents or such additional time as may be allowed by the Engineer under the contract.

The work shall be done to complete satisfaction of the Owner and, in the case the Federal Government or any agency thereof is participating in the payment of the cost of construction of the work, the work shall also be subject to inspection and approval at all times by the proper agent or officials of such government agency.

The parties hereto agree that this contract in all things shall be governed by the laws of the State of Missouri.

Contractor agrees it will pay not less than the prevailing hourly rate of wages to all workers performing work under the contract in accordance with the prevailing wage determination issued by the Division of Labor Standards of the Department of Labor and Industrial Relations for the State of Missouri and as maintained on file with the Boone County Public Works Department.

The Contractor further agrees that it shall forfeit as a penalty to the County of Boone the sum of \$100.00 for each worker employed for each calendar day or portion thereof such worker is paid less than the stipulated rates set forth in the prevailing wage determination for the project for any work done under this contract by the Contractor or by any Subcontractor employed by the Contractor pursuant to the provisions of Section 290.250 RSMo. The Contractor further agrees that it will abide by all provisions of the prevailing wage law as set forth in Chapter 290 RSMo. and rules and regulations issued thereunder and that any penalties assessed may be withheld from sums due to the Contractor by the Owner.

The contractor agrees that he will comply with all federal, state, and local laws and regulations and ordinances and that he/she will comply and cause each of his/her subcontractors, and directives pertaining to nondiscrimination against any person on the grounds of race, color, religion, creed, sex, age, ancestry, or national origin in connection with this contract, including procurement of materials and lease of equipment; therefore, in accordance with the special provisions on that subject attached hereto, incorporated in and made a part of the Contract.

The Contractor expressly warrants that he/she has employed no third person to solicit or obtain this contract in his behalf, or to cause or procure the same to be obtained upon compensation in any way contingent, in whole or in part, upon such procurement; and that he has not paid, or promised or agreed to pay to any third person, in consideration of such procurement, or in compensation for services in connection therewith, any

brokerage, commission or percentage upon the amount receivable by him hereunder; and that he has not, in estimating the contract price demand by him, included any sum by reason of such brokerage, commission, or percentage; and that all moneys payable to him hereunder are free from obligation of any other person for services rendered, or supposed to have been rendered, in the procurement of this contract. He further agrees that any breach of this warranty shall constitute adequate cause for the annulment of this contract by the Owner, and that the Owner may retain to its own use from any sums due to or to become due hereunder an amount equal to any brokerage, commission, or percentage so paid, or agreed to be paid.

The Owner agrees to pay the Contractor in the amount: \$ 140,181.75

One Hundred Forty Thousand One Hundred Eighty One Dollars and Seventy Five Cents (\$140,181.75)

as full compensation for the performance of work embraced in this contract, subject to the terms of payment as provided in the contract documents and subject to adjustment as provided for changes in quantities and approved change orders.

IN WITNESS WHEREOF, the parties hereto has at Columbia, Missouri	-	on
(Date)		
CONTRACTOR: APAC MISSOURI	OWNER, BOONE COUNTY, MISS	SOURI
By: Haw - A Rivey Authorized Representative Signature By: Shawn A Rivey Authorized Representative Printed Name Title: Vice President	By: Kare M. M. M. Kenneth M. Pearson, Presiding Co	Denomissioner er, Acting
Approved as to Legal Form: CJ Dykhouse Boone County Counselor	ATTEST: Wendy Noren, County Clerk	. Novenk
AUDITOR CERTIFICATION In accordance with RSMo 55.660, I hereby certify the available to satisfy the obligation(s) arising from this the terms of the contract do not create a measurable	s contract. (Note: Certification of this co- county obligation at this time.)	on balance exists and is ntract is not required if
Signature by Cy #19-15APR10	Date App	propriation Account

245 -2010

CERTIFIED COPY OF ORDER

STATE OF MISSOURI
County of Boone
May Session of the April Adjourned
Term. 20

10

10

10

10

10

the following, among other proceedings, were had, viz:

Now on this day the County Commission of the County of Boone does hereby approve the application by Boone County, Missouri for the Recreational Trails Grant in the amount of \$21,792.75. It is further ordered Commissioner Elkin is hereby authorized to sign said grant application.

Done this 13th day of May, 2010.

ATTEST:

Wendy S. Noren

Clerk of the County Commission

Kenneth M. Pearson

Presiding Commissioner


Karen M. Miller

District I Commissioner

Skip Elkin

District II Commissioner

Order # 245-2010



MISSOURI DEPARTMENT OF NATURAL RESOURCES RECREATIONAL TRAILS PROGRAM FY2010 APPLICATION Project No#: ____

Project No#: _____
Project Category:

(Division of State Parks use only)

1.	Boone County Government				
	NAME OF AGENCY OR ORGANIZATION RE	QUESTI	NG GRANT FUN	IDS	
	801 E. Walnut, Columbia, Missouri, 65201				
	ADDRESS CITY		STATE	ZIP	
2.	Porcshe Moran, 573-886-4312 APPLICATION PREPARER			HONE NUM	RER
	ALL EIGHTON FREI ARER			HONE NOIL	DLK
	801 E. Walnut, Rm 243, Columbia, Missouri, 6: APP PREPARER ADDRESS	5201 CITY		TATE	ZIP
	AFF FREFARER ADDRESS	CITT	3	MAIL	ZIF
	pmoran@boonecountymo.org 573-886-4311 EMAIL ADDRESS			AX NUMBER	
	EMAIL ADDRESS			AX NUNDE	`
2	Chia Ellia Associata Comunication of 572 000	4005			
3.	Skip Elkin, Associate Commissioner, 573-886- PROJECT CONTACT PERSON	TITLE	F	PHONE NUM	BER
	204 F. Walaut Dra 242 Calumbia Missauri C	E004			
	801 E. Walnut, Rm 243, Columbia, Missouri, 6 PROJECT CONTACT ADDRESS	CITY		STATE	ZIP
	- Allin Observations and F72 000 4014				
	selkin@boonecountymo.org, 573-886-4311 EMAIL ADDRESS		F	AX NUMBEI	₹
4	ILC CONCRESSEDED ON Plains Lucilians		District	0	
4.	U.S. CONGRESSPERSON Blaine Luetkeme	<u>еүет</u>	District	<u>9</u>	
5.	STATE REPRESENTATIVE: Mary Still		District 025		
6.	STATE SENATOR: Kurt Schaefer		District	19	
1.	PROJECT APPLICANT (Check One)	ederal	State X	Local Gove	ernment
	☐ Not-for-profit ☐ For Profit ☐ Other	(Explain)			
8.	NAME OF TRAIL PROJECT: MKT Trail Emb	ankmen	t Stabilization Pro	oject	
9. SE	LOCATION OF TRAIL PROJECT: X COUN	NTY [CITY	TOWNSHIP,	RANGE,

13. DESCRIBE YOUR TRAIL PROJECT:

[up to 14 points]

This question asks you to provide a written description of your project. What are you proposing to construct, renovate or maintain? If your project is one phase of a larger project, clearly specify and state what will be accomplished in this phase that you are requesting RTP funding for this project. Describe notable project features that your project provides access to features that may be aesthetic, cultural, historical and natural. Does your project have a unique facet, if so describe such (e.g. provides access to the only diamond mine in North America). Briefly describe the notable benefits your project will provide to the community.

[Response limit = 1 page]

The proposed project is for maintenance of the existing MKT Nature and Fitness Trail due to weather related damage. If awarded RTP funding, the Boone County Public Works Department staff will do a one-phase bank stabilization project to reduce flood damage on the 4.2 mile County-owned section of the MKT Trail. County maintenance workers will construct soil drains in 50- foot increments along the Hinkson Creek bank. The goal is to drain the dirt from the creek bank and take pressure off of the weaker soil. This will stop the trail from dropping into the creek during periods of heavy rain.

The County's portion of the MKT Trail, which is located next to the Hinkson Creek, is damaged at least once each year because of flooding. Since 2007, the County has spent an average of \$30,000 a year on repairs to its section of the trail. These temporary repair measures have served as a bandage rather than a permanent solution to the problem. The proposed bank stabilization project would eliminate the need for costly annual repairs and bring some much-needed economic relief to the citizens of Boone County. In addition, the health of this section of the trail is essential for residents and visitors to safely enjoy the MKT trail and to gain access to the Katy Trail.

The MKT Trail is one of the top trails in Boone County. It is jointly owned by the City of Columbia and the County of Boone. In 2000, it was designated as a Community Millennium Trail by the White House Millennium Council. It is used year-round for bicycling, hiking, jogging, walking and cross country skiing. The trail has both local and regional significance as the County's portion of the trail connects to the state's Katy Trail.

(Photos of the trail are attached with captions on the back of each photo)

[up to 5 points] PLEASE COMPLETE BELOW THE FOLLOWING BASIC DETAILS ON YOUR TRAIL PROJECT AS APPLICABLE: (Please circle your answer below)

Trail Surface Materials	Crushed Limestone	(No points)
Trail Sub-base Materials	1-inch aggregate	(No points)
Width of trail	10 (feet) (No points)	

Length of trail

4.2 miles (feet/miles) (up to 5 points)

10 miles or more - 5 points: 5- 10 miles of trail - 3 points: 0- 4 miles of trail - 2 points

	to times of thore – 5 points. 5- to times of trail – 5 points.	0-4111163-01	traii – 2 points
14.	PROJECT SIGNIFICANCE (1) Please check the one box that most aptly identifies the opposed trail project using the categories listed below. [Response limit = ½ page]		gnificance of the
	☐ National or international significance ☐ Regional significance (several counties or parts there ☐ Local significance (one city, town, or municipality)	(10 pc of) (3 poin (1 poi	ts)
15.	S YOUR PROJECT IN A WETLAND? (permits)	Yes	⊠ No
16.	S YOUR PROJECT IN A FLOODPLAIN? (permits)	X Yes	No
17. 19	S YOUR PROJECT IN A WILDLIFE REFUGE?	Yes	⊠ No
	IS YOUR PROJECT IN A HISTORIC OR ARCHAELOGICAL LOCATION? (SECTION 106)	Yes	⊠ No
F 5	PROVIDE SOME BACKGROUND INFORMATION ABOUT YOU long has your organization existed? What is the mission of 101(c)(3)? How many staff and/or members are affiliated with lenote any experience working with this kind of project? [Res	of your organithe organizat	ization? Is it ion? Please
auth citiz	ne County Government has existed since 1821. Boone County ority to make policy and legislative decisions. The County proens with daily services such as law enforcement, road and bridgices. The County has 377 employees.	vides approx	imately 150,000
the N the v hour	Boone County Public Works Department provides maintenance MKT Trail every year. Staff from the Boone County Public Work on the proposed project. The crew for the project will include a week. The proposed project will be completed in one phase in working days to finish.	orks Departme lude five to si	ent will be doing x workers for 40

20. **PROJECT ASSURANCES.** Provide assurances that your organization can complete the project within two years of being awarded the grant. What funding is available to complete the project? (Note: grant funds are not distributed upfront, they are distributed on a reimbursement basis.) Attach an assurance letter from your organization's financial officer. Attach letters of "Intent to Donate" as documentation for donations (land, labor, equipment or materials). Be sure to reference your attachments. [Response limit = ½ page]

See attached letter from Boone County Auditor June Pitchford (Attachment C)

21. COST ESTIMATE

[2, 5 or 8 points]

(1) Project Budget

Fill out the budget table on next page. List the budget items in the left column, as shown below, and determine which items or portions of items will be paid by the grant and how much will be paid by matching funds. Not all items may be applicable to your project, change the item categories as needed. Grant funds can reimburse up to eighty percent of total project cost. (Refer to the reimbursement request points below with the asterisk)

Matching funds can come from the applicant's resources or from a third-party donation to the applicant for cash, materials or labor. There is a grant funds reimbursement cap of **\$100,000**. (Tip: sum rows across and sum columns down. The total project cost goes in the very bottom right-hand corner of the grid.)

Points are awarded as follows based on the percentage of grant funds requested. <u>Please</u> make your request in whole dollar amounts only.

* Grant Funds Request Points

Up to 60% 8 points 61% - 70% 5 points 71% - 80% 2 points

Budget Items	Grant	Matchir	ng Funds	Total Cost
		Applicant	Donation (by 3 rd party)	
1. Labor	\$0	\$9,619.20	\$0	\$9,619.20
2. Trail Materials	\$14,812.75	\$0	\$0	\$14,812.75
Equipment Purchase Already have needed equipment	\$0	\$0	\$0	\$0
4. Signage N/A	\$0	\$0	\$0	\$0
 Planning (limited to ≤ 10% of grant request) N/A 	\$0	\$326.97	\$0	\$326.97
6. Cultural Resource Survey N/A	\$0	\$0	\$0	\$0
7. Other 1)Removals Haul Off 2)Tandem Axle Truck 3)Trackhoe	\$6,980	\$0	\$0	\$6,980
Totals	\$21,792.75 (not to exceed \$100,000)	\$9,946.17	\$0	\$31,738.92

Total grant amount divided by total project cost = 68.6 percent of grant match

(2) Budget Details

Provide details for each cost category you list in the project budget. List the materials you plan to use, equipment you propose to purchase, labor details, etc. Include the assumptions used to determine the cost figures (e.g., wage rates, unit costs, etc.).

1. Labor

- 1 MW II @ ave billable rate of \$19.44/hr X 80 hours = \$1,555.20
- 3 MW III (a) ave billable rate of \$22.79/hr x 240 hours = \$5,469.60
- 1 MW IV @ ave billable rate of \$32.43/hr X 80 hours = \$2,594.40

Total = \$9,619.20

2. Materials

Material Costs

Type 2 Rock Blanket - 750 tons @ \$7.70/ton = \$5775.00
3" Clean Rock - 225 tons @ \$6.27/ton = \$1,410.75
3/8" Trail Surface Rock - 150 tons @ \$7.98/ton = \$1,197.00

Fabric Soil Separator - \$530

Sediment Fence - 275' @ \$1/ft. = \$275

Material Haul Costs

5.00/ton X 1125 ton = 5625.00

Total = \$14,812.75

3. Equipment Purchase

N/A

4. Signage

N/A

5. Planning (limited to $\leq 10\%$ of grant request)

Contact Mary for up to date of time spent

6. Cultural Resource Survey

N/A

7. Other

Removals Haul Off

1125 tons/ 15 ton/load = 75 loads 75 loads @ 30 min. /trip = 37.5 hours (40 hours rounded)

Tandem Axle Truck @ \$46.50/hour billable rate X 40 hours = \$1,860

Excavation Costs

Track hoe @ \$64/hour billable rate X 80 hours = \$5,120

Please attach not more than one page of detailed budget data (may be double-sided).

22. PARTNERSHIPS

[up to 12 points]

Partners may be involved in the planning, land contribution shared, development and post-construction facets of the project including but not limited to maintenance, trailwatch security and condition inspection, and recreational program use of the trail and its facilities. Partners may include private citizens, organizations, businesses and/or governmental agencies. Describe the role of any contributing partners or donors involved with this project. What is their intended contribution (time, materials, equipment, cash, or land)? Is your project a shared-corridor that enhances what may be deemed otherwise undesirable (e.g. a greenway in a storm water, utility or transportation corridor)? Documentation required. (Attach your contributing partners' letters of commitment (time, materials, equipment, cash, land, etc) – Letter of Support are welcome but are not scored) [Response limit = ½ page]

A letter of support from the City of Columbia is attached.

(1) DONATIONS

[up to 5 points]

(THIS IS ONLY APPLICABLE IF YOU HAVE DONATIONS BY A 3RD PARTY IN YOUR COST ESTIMATE DONATION TOTAL ON PAGE 22) What is the total amount of donations to the project? (Include the value of land, labor, supplies, cash, and equipment). Donations are from an outside group, entity or person. In other words a city, county or school cannot donate to itself. This portion should be addressed very seriously because you will be requested to submit signatures, cancelled checks, or other documentation before processing reimbursements due to this is a part of your final application scoring process.

Donation of Land: \$ N/A	Applicant may not take title to the property until a project application has been approved by the Federal Highway Administration. A letter of intent to donate from the landowner must accompany your application to receive points.
Donation of Labor: \$ N/A	A letter of intent to donate from the volunteer/organization must accompany your application to receive points.
Donation of Supplies /Equipment: \$ N/A	A letter of intent to donate from the donor must accompany your application to receive points.
Donation_of Cash: \$ N/A	A letter of intent to donate from the donor must accompany your application to receive points.
Donation Total: \$ N/A	This donation total should match your cost estimate donation total on page 22.

Donation/Point Table

	Scale	
Greater Than or	To	Points
Equal to		
	9%	0
10%	20%	1
21%	40%	2
41%	60%	3
61%	80%	4
81%	100	5

23. WHAT STANDARDS/GUIDELINES ARE YOU USING TO BUILD THIS TRAIL? (Check all that apply)

	(
	☐ Universal Access to Outdoor Recreation - A Design Guide
	☐ International Mountain Bicycling Association
	☐ Outdoor Stewardship Institute (formerly known as CODI)
	☐ Equestrian Trail Guidelines for Construction and Maintenance
	☐ USFS Service Standard Specifications for Construction & Maintenance of Trail
	☐ ADA Standards for Accessible Design (Department of Justice)
	 National Off-Highway Vehicle Conservation Council
	🕱 Please identify other trails standards and guidelines
	The existing MKT Trail is an aggregate base constructed on the old railroad bed.
Γhe	proposed project does not include rebuilding the trail or building a new trail.
	

24. TRAIL MANAGEMENT (PLANNING AND MAINTENANCE) [up to 4 points]

Describe how your organization will adequately plan and manage the operational aspect of this trail for the intended users. Examples of management considerations in the planning & design phase include planning adequate sightlines, trail width, head clearances, appropriate surface material, signage, lighting, vehicular barriers, etc. Please discuss your post-completion trail maintenance plan which could include trail etiquette programs, public awareness campaigns, safety programs, emergency preparedness and volunteer outreach. Be sure to include "who is doing what" in your discussion.

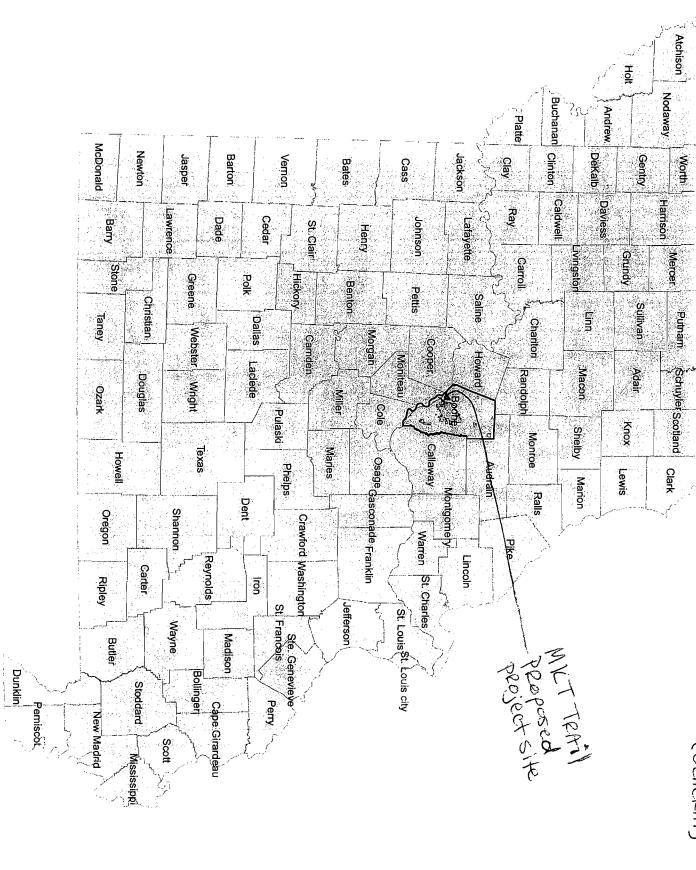
[Response limit = ¾ page]

Boone County has adequately planned for the intended user groups of the MKT Trail and will provide continued maintenance of the trail for the safety and comfort and enjoyment of these users.

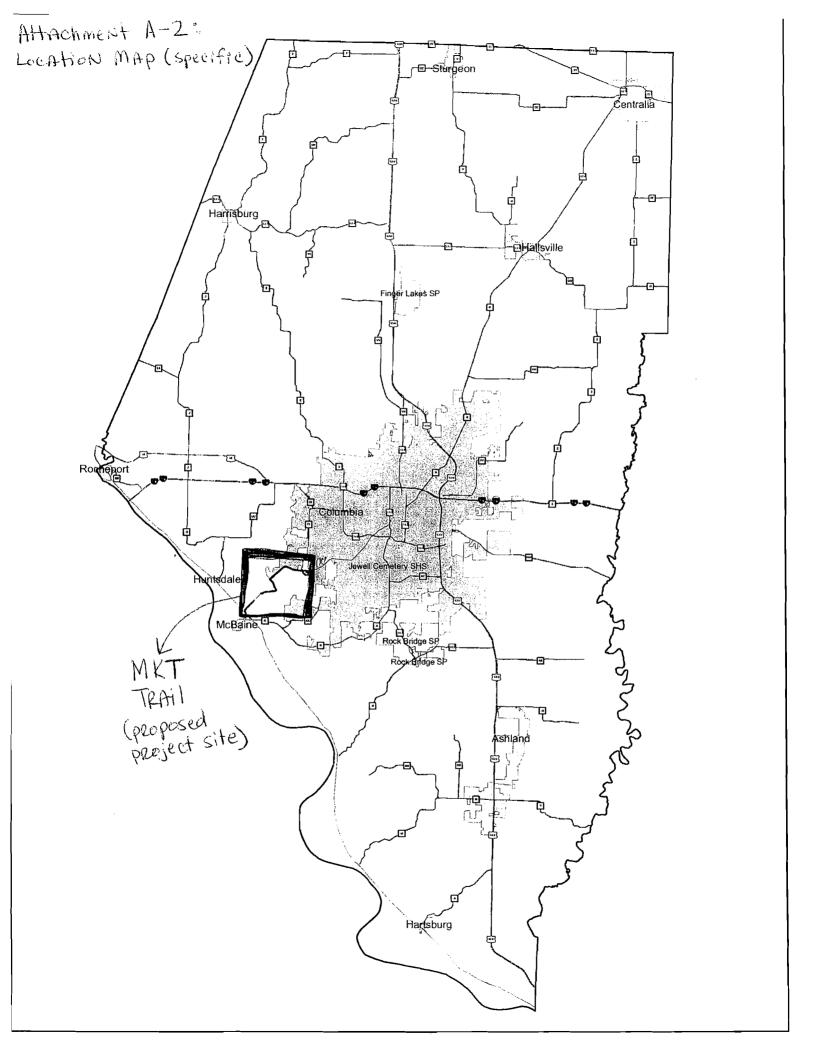
The Boone County Public Works Department and Boone County Facilities Maintenance Department work together to ensure that the County's section of the MKT Trail is operational for public use. The proposed embankment stabilization plan was designed by a Boone County Public Works engineer. The plan will not change the way that the public uses the trail in terms of sightlines, trail width, head clearances, surface materials, signage, lighting, vehicular barriers etc. When the trail is not useable due to weather

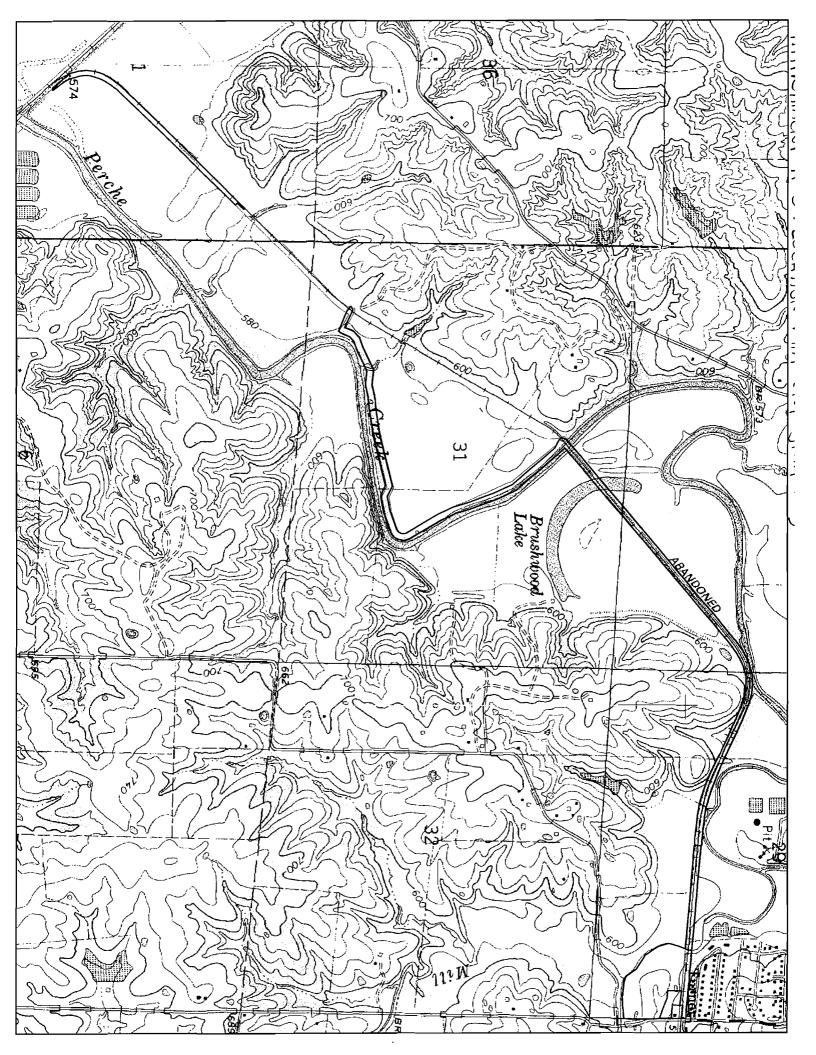
related damage, the County lets the public know through signage on the trail, updates on the official County Web site and through email alerts to citizens and the media.

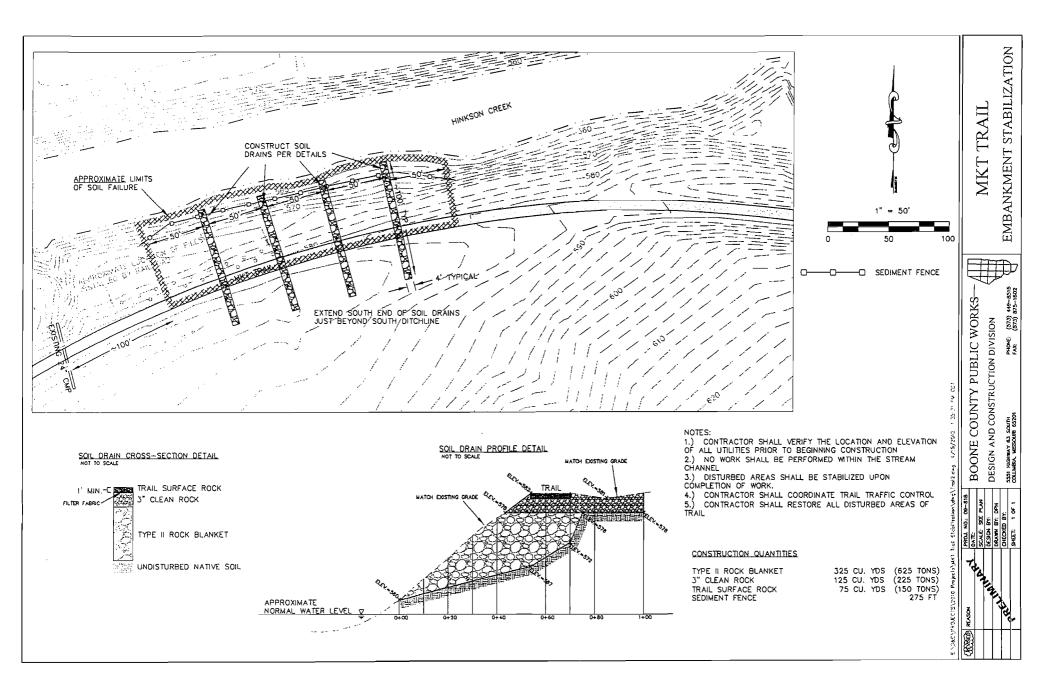
25.	Year 2009)?	fation receive a Re	creational Trails Pi	rogram gram	. iast year (riscai	
	,	Yes	[0 points]	No No	[5 points]	
26.	6. Did your organization participate in a Recreational Trails Grant Workshop/Webinar this year in (Fiscal Year 2010)?					
		X Yes	[3 points]	No	[0 points]	
27.	OVERALL APPLICATION PROJECT MERIT			[up to 10 points]		
	• •	ll be given from 0-10 proposed project, i	•			
28.	CERTIFICATION	OF RESPONSIBLE P	ERSON:			
Pı	correct to the bes on the basis of the data submission funding."	that the information of the st of my knowledge. The information submits an interest of the state	I understand that the itted. The submission being withdaten to the inguither the items of the it	is application on of incorrect trawn from co	will be rated solely data or the lack of	
LUCIE SERVICE	Editori (vizi na Erichi in this isso i na nice (vizi na Erichi).	Principle Company of the State	undani Beleggaharani kat kara okan daren udaren	restribute on Alexandria de la constanta de la		



Attachment A-1: Location Maps









BOONE COUNTY AUDITOR

ATTACHMENT: C

June E. Pitchford

BOONE COUNTY GOVERNMENT CENTER

801 East Walnut, Room 205 • Columbia, MO 65201-7729 • (573) 886-4275 OFFICE • (573) 886-4280 FAX

April 28, 2010

MO Department of Natural Resources Division of State Parks Grants Management Section Attn: Bonnie Higdon P.O. Box 176 Jefferson City, MO 65102-0176

Dear Ms Higdon:

I have been asked to provide this letter of assurance as part of the County's application for funding from MoDNR's Recreational Trails Grant Program.

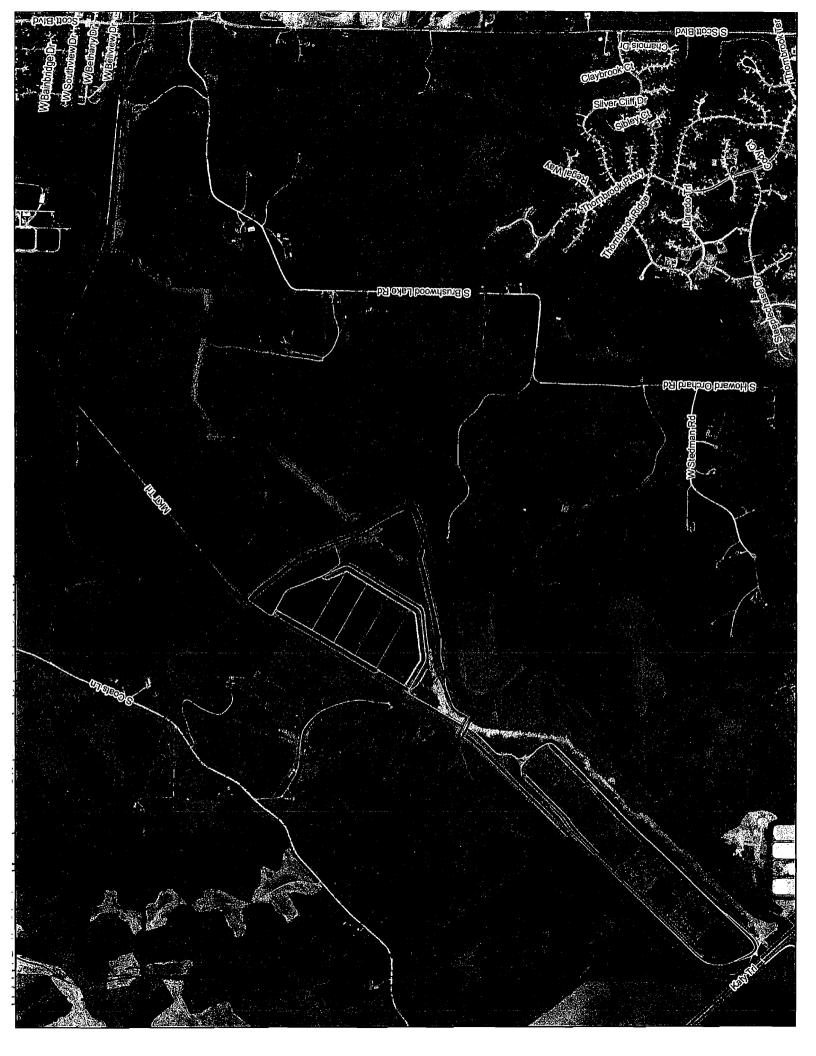
The County receives grant funding for various programs and activities and most of them are structured as reimbursement-type grants. In the event the County is awarded a recreational trails grant, the County will be financially able to pay for the grant-eligible costs at the time payment is due, obtaining subsequent reimbursement from the MoDNR.


At this time, the County does not have any amount appropriated for the local match requirement for this grant. The County's budget policy does not permit the County to budget for *potential* grants; instead, the budget includes appropriations associated only with grants that have actually been awarded to the County. The budget is amended as necessary throughout the year in the event additional grants are received. Should the County receive a recreational grant award, the County Commission would amend the annual budget and establish an appropriation for the local match at that time.

I hope the foregoing satisfactorily addresses the assurance provisions of the grant application. Please contact me if you need additional information or have any questions.

Sincerely,

June E. Pitchford





Boone County, Missouri Unofficial Document

WARRANTY DEED 424
Filed for record on April 2nd, 1991, at 4:25 o'clock
M. in Boone County, Mo.
Document No. 4260 recorded in Book 815 page 424
BETTIE JOHNSON, Recorder of Deeds
THIS DEED, made and entered into thisZwL day ofAprilA.D. One
Thousand Nine Hundred and Ninety- Ove , by and between Leah Frances
Bailey, a widowed single person of Boone County, State of Missouri, party
or parties of the first part, and Boone County, Missouri, a political
subdivision of the state of Missouri,
(Constants and the address to)

County of Boone **%Boone County Commission** Daniel Boone City-County Bldg. 5th Floor 701 E. Broadway Columbia, Mo 65201

party or parties of the second part:

WITNESSETH. That the said party or parties of the First Part, for and in consideration of the sum of ten dollars and other valuable consideration paid by the said party or parties of the Second Part, the receipt of which is hereby acknowledged, does by these presents Grant, Bargain and Sell, Convey and Confirm, unto the said party or parties of the Second Part, the following described real estate situated in the County of Boone, in the State of Missouri to-wit:,

A strip of land one hundred ten (110) feet in width over and across parts of Tracts One (1), Two (2), and Three (3) of the land described in a warranty deed recorded in Book 293 at Page 361 of the Boone County Records; situate in the west half of southwest quarter of Section 29, in the southeast quarter of Section 30, and in the north half of Section 31, all in Township 48 North, Range 13 West, Boone County, Missouri; said strip lying fifty-five (55) feet in width on each side of the following described centerline:

Starting at the quarter section corner common to Sections 29 and thence with the north line of the southwest quarter of said Section 29, 5.83 22'30"E., 1324.83 feet to the northeast corner of the west half of said southwest quarter; thence with the east line of said west half, S.1 41'00"W., 1082.83 feet to the POINT OF BEGINNING on the centerline of the abandoned Missouri, Kansas, and Texas Railroad, Columbia Branchline; thence with said centerline, N.66 04'20"W., 813.86 feet to P.T. station 149+14; thence on a curve to the left having a radius of 970.38 feet, an arc distance of 1089.00 feet to the P.C. of said curve; thence S.49 37'40"W., 2424.47 feet to the line between said sections 30 and 31 at a point S.89 03'40"E., 383.75 feet from the quarter section corner common

Boone County, Missouri Unofficial Document

425

to said sections; thence continuing S.49 37'40"W., 513.32 feet to the north-south quarter section line of said Section 31 at a point S.1 14'50"W., 388.88 feet from the quarter section corner common to said Sections 30 and 31; thence continuing S.49 37'40"W., 900.07 feet to the END of the described centerline in the center of Bridge No. V-171.6 and containing 14.50 acres and shown as Tract B of survey recorded in Book 813, Page 49 of the Boone County Records.

Address of Property: 4525 S. Brushwood Lake Road, Columbia, Missouri 65201

TO HAVE AND TO HOLD the same together with all the rights, immunities, privileges and appurtenances to the same belonging unto the said party or parties of the Second Part, and to its successors and assigns forever, the said party or parties of the first part hereby convenanting that said party or parties and the heirs, executors, and administrators of such party or parties shall and will warrant and defend the title to the premises unto the said party or parties of the Second Part, and to its successors and assigns of such party or parties forever, against the lawful claims of all persons whomsoever,

IN WITNESS WHEREOF, the said party or parties of the First Part has or have hereunto set their hand or hands the day and first year above written.

Leah Frances Bailey

State of Missouri

County of Boone

377.72

On this 2 day of 4 day of 199/, before me personally appeared Leah Frances Failey to me known to be the person or persons described in and who executed the foregoing instrument, and acknowledged that they executed the same as their free act and deed.

IN TESTIMONY WHEREOF, I have hereunto set my hand and affixed my official seal, at my office in Boone County, Missouri, the day and year first above written.

() 1

Notary Public

PARSIA B. RATCHOURS
MOTARY PUBLIC STATE OF PROGRESS
COCIE COUNTY
MY COTSECRICE EXP. APR. 16,1784

My term expires

2

STATE OF MISSOURI

The OF 11

t, the undersigned Recorder of Deeds for said county and state do hereby certify that the foregoing instrument of writing was filed for record in my office on the 2ND day of APRIL 19 9 at 4 o'clock and 25 minutes P H and is truly recorded in Book 815 Page 474

Witness my hand and official seal on the day and year aforesaid.

BETTIE JOHNSON, RECORDER OF DEEDS

Disa Victor, deputy

THIS DEED, Made and entered into this , by and between Fred Motter, Trustee of the Geraldine Martin Revocable Trust dated the 28th day of September, 1984, party or parties of the first part of County of Boome, State of Missouri, grantor(s) and Boome County, Missouri, a political subdivision of the state of Missouri, party or parties of the second part, grantee(s). Grantee's mailing address:

Boone County BBoone County Commission
Daniel Boone City-County Bldg.
Columbia No 65201

Firmcooth, that the said party or perties of the first pert, in consideration of the sem of ran delim station paid by the said party or perties of the assume part, the faculty of which is becoky estamologism. As, Romios, Rainnes, and forewor (pit-claim, anto the said party or parties of the sound part and its bu-blowing described Lots, Trants, or Parcels of Land, Lying, being and situate in the Commany of Reuse, States

All right title and interest in and to the abandoned railroad right-of-way formerly called the Columbia Branch of the MXET Railroad lying south and east of the centerline of said right-of-way described in survey recorded at book 7 page 47 of the survey records of Boone County, Nissouri together with all right title and interest in and to a private 20 foot wide road abutting the south and east line of said railroad right of way described in Kasement For Road Purposes at Book 482 Page 25 and Roadway Affidavit at Book 482 Page 232 of the deed records of Boone County, Missouri as it joined grantor's real estate in the Northwest quarter of Section 6, Township 47 North, Range 13 West and the east half of Section 1, Township 47 North, Range 14 West of the Fifth Principle Meridian described in Deed recorded in Book 439, Page 736 and Deed recorded in Book 514, Page 848 of the Deed Records of Boone

To have and to hold the same with all the rights, immediate, privileges and apparentments belonging unto the said party or parties of the second part and its successors and assigns, forever, so that nather the said party or parties of the first part, or their heirs, nor any other person or parases for them to is their name or behalf, shell as will become any right or title to the athreads presides, or any party thereof, but they and every one of them shell, by the those presents,

Tod Motter d' Motter, Trustee

State of Missouri

County of Boons

On this 13th day of October, 19 93, before me personally appeared Fred Mottag, Trustee of the Geraldine Martin Revocable Trust dated September 28, 1984, to me known to be the person described in and who executed the foregoing instrument, and acknowledged that he executed same on behalf of caid trust and acknowledged to me that he executed same for the purposes therein stated.

IN TESTIMONY MEREOF, I have hereunto set my hand and affixed my official meel in the County of Booms and Etate sforeeaid, the day and year first above written.

Karen Kan Cum

Notary Public (Signature)

Raren Kay Cummingham
Print or type name of Notary Public Commission Expires November 27, 1996

STATE OF HISSOURI) COUNTY OF BOOKE

I, the undereigned Recorder of Deeds for said county and state do certify that the foregoing instrument of writing was filed for record office on the 17th day of October 1993 at 5 o'cleck and 01:59 at 18 at 18

Mitness my hand and official seal on the day and year aforesaid.

TORREST, RECORDER OF DEEDS



CITY OF COLUMBIA, MISSOURI

PARKS AND RECREATION DEPARTMENT

May 7, 2010

Ms Bonnie Higdon, Missouri Department of Natural Resources Division of State Parks, Grants Management Section P.O. Box 176 Jefferson City, Missouri 65102-0176

Dear Ms. Higdon:

This letter is to express the strong support of the City of Columbia's Department of Parks and Recreation for Boone County's 2010 grant application to the Recreational Trails Grant Program for funding to address a serious erosion problem occurring along the County's portion of the joint City/County MKT Trail.

The 8.2 mile MKT Trail links downtown Columbia to the 200 mile statewide Katy Trail. The City of Columbia manages and maintains the 4.7 mile portion of the trail that extends from Fourth and Cherry Streets in downtown Columbia to Scott Boulevard at the far southwest edge of the City. Boone County maintains and operates the 3.2 mile portion of the trail leading from Scott Boulevard to the Katy Trail. The jointly managed trail provides a critical link to the statewide trail for both the citizens of Columbia and those of rural Boone County.

A section of the County's portion of the trail is now threatened by a serious erosion problem occurring from flooding of the nearby Hinkson Creek. Should this situation not be corrected it is possible that City's link to the statewide system will be lost. Funding of this grant application will allow the erosion problem to be corrected prior to serious damage occurring to that portion of the trail.

Our Department fully supports the County's efforts to address this threat to a key link in our community's trail system and would strongly encourage the positive consideration of this grant request.

Sincerely,

Michael J. Hood

Director

